## THE BIPARTISAN INFRASTRUCTURE LAW

Building Real Results for North Carolina





# TABLE OF CONTENTS

What's in the Law?

**Results for North Carolina** 

Success Stories

Important Facts

Index of Projects

### Index of Infrastructure Projects

Alamance County	44
Anson County	45
Ashe County	45
Avery County	46
Beaufort County	47
Bladen County	48
Brunswick County	48
Buncombe County	50
Burke County	54
Cabarrus County	55
Caldwell County	57
Carteret County	58
Caswell County	59
Catawba County	60
Chatham County	62
Cherokee County	63
Chowan County	64
Clay County	64
Cleveland County	65
Columbus County	66
Craven County	68
Cumberland County	69

Currituck County
Dare County
Davidson County
Davie County
Duplin County
Durham County
Edgecombe County
Forsyth County
Franklin County
Gaston County
Granville County
Greene County
Guilford County
Halifax County
Harnett County
Haywood County
Henderson County
Hertford County
Hoke County
Hyde County
Iredell County
Jackson County

Johnston County	101	Randolph County	125
Jones County	103	Richmond County	126
Lee County	103	Robeson County	127
Lenoir County	104	Rockingham County	130
Lincoln County	105	Rowan County	131
Macon County	105	Rutherford County	133
Madison County	106	Sampson County	134
Martin County	107	Scotland County	135
McDowell County	108	Stanly County	135
Mecklenburg County	108	Stokes County	136
Mitchell County	113	Surry County	137
Montgomery County	113	Transylvania County	138
Moore County	114	Tyrrell County	138
Nash County	115	Union County	139
New Hanover County	116	Wake County	142
Northampton County	118	Warren County	150
Onslow County	118	Washington County	150
Orange County	120	Watauga County	151
Pamlico County	121	Wayne County	152
Pasquotank County	121	Wilkes County	153
Pender County	122	Wilson County	154
Person County	122	Yadkin County	155
Pitt County	123	Yancey County	155

The Bipartisan Infrastructure Law is a big win for all North Carolinians, funding infrastructure projects and creating good-paying jobs without raising taxes. As a member of the bipartisan infrastructure group in the Senate, I worked hard to ensure this package improves North Carolina's roads, highways, and bridges and provides significant funding for broadband access and clean water infrastructure. I am proud we could get this important legislation signed into law."



TOTAL DESIGNATION OF THE OWNER.

TRANSPORT OF TRANSPORT

TATALAN DALAR DALAR

R \* R \* R \*

# # # # #

\* \* # \* \* \*

\* 8 \* 8 \* 8 8 \* 8 \* 8

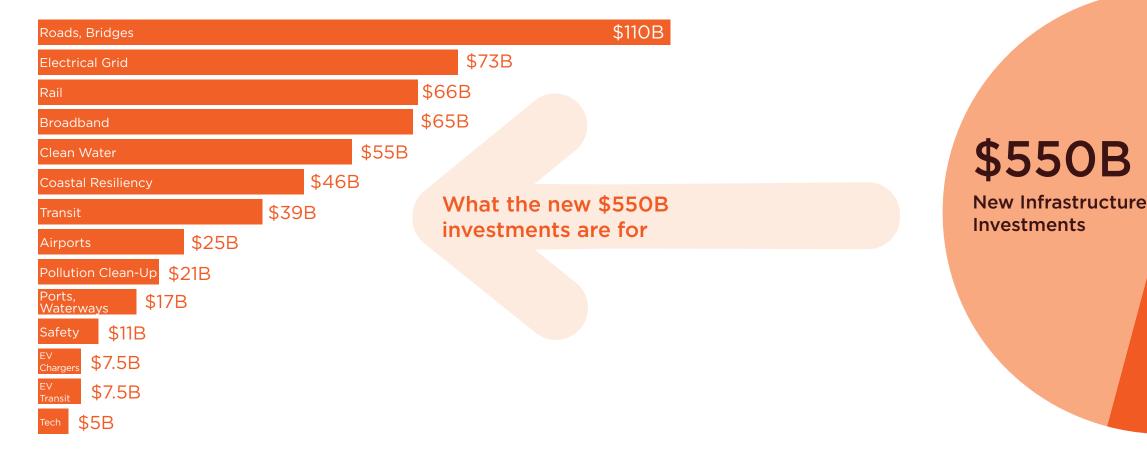
\* 8 \* 8

## WHAT'S INTHE LAW?



## What's in the Law?

The law is exclusively focused on funding real infrastructure. The majority of funding, roughly \$650 billion, is simply for reauthorization of the surface transportation program, which Congress needs to do every several years just to maintain our nation's already badly aging infrastructure. The remaining \$550 billion will be used for new investments to start modernizing and building infrastructure like roads, bridges, airports, broadband, water, and electrical grids.



## How Is It Paid For?

\$550 billion for new infrastructure improvements is paid for in a responsible way without raising taxes and will help generate billions in economic growth for decades to come.

The law is funded in part by using unspent unemployment insurance and unspent COVID-19 recovery funding.

## \$650B

Surface Transportation Program Reauthorization

## RESULTS FOR NORE CARO



NORTH

## How Does North Carolina Benefit?

ROADS

## \$7.2B

Funding is being used to repair and rebuild roads, including more than 3,000 miles of highways in "poor" conditions.

\$1.5B Funding will help provide broadband services to more than 400,000 North Carolinians who still don't BROADBAND have access.



## \$911M

Funding is being used to build and improve public transit systems across NC in efforts to reduce traffic congestion and provide alternative transportation options.



Funding has already been awarded to NC for airport construction and improvements.



\$457M Funding is being used for bridge construction and repair. NC has nearly 1,500 bridges considered in "poor" conditions.



\$440M

water for NC families.



\$144.2M Funding has already been awarded to NC for infrastructure resilience.

#### Funding is being used to ensure safe and clean drinking

## Rural Broadband Expansion Across North Carolina

One of the key provisions of the Bipartisan Infrastructure Law that Senator Tillis helped negotiate was expanding access to broadband services in rural communities. In total, North Carolina will receive at least **\$1.5 billion**, and counties across the state are already receiving broadband grants.

#### **DID YOU KNOW?**



More than **400,000** North Carolinians lack access to high-speed internet, including many who live in rural communities that do not have any high-speed internet infrastructure.

#### Some Examples of Broadband Funding Already Awarded Include:

#### Lenoir County

Secured more than **\$29 million** to bring high-speed internet to 15,256 unserved households.

#### Warren and Halifax Counties

Secured **\$17.5 million** to deploy a fiber-to-the-premises network to connect 5,434 people, 100 businesses, 76 farms, and 22 educational facilities to high-speed internet.

#### **Robeson and Scotland Counties**

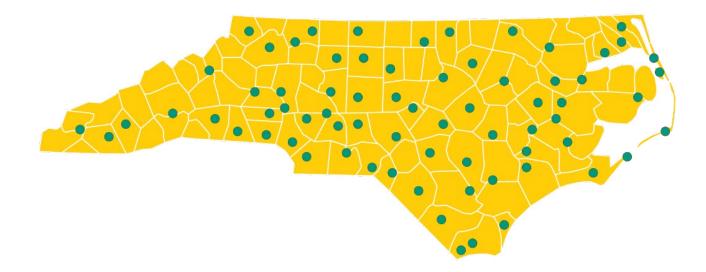
Secured **\$25 million** to connect 13,972 people, 198 businesses, 166 farms, and 18 public schools to high-speed internet.




A number of colleges and universities are also receiving grants to expand broadband access to students. Johnson C. Smith University in Charlotte secured a \$5.7 million grant for the purchase of broadband internet service and to train information technology personnel. Fayetteville State University in Fayetteville secured a \$4.9 million grant to improve broadband utilization and cybersecurity. Bennett College in Greensboro secured a \$700K grant to ensure adequate broadband and Wi-Fi capabilities on campus.

## **Modernizing NC's Airports**

71 Airports across North Carolina have received \$458 million from the Bipartisan Infrastructure Law, including Asheville Regional Airport, which received a \$15 million grant. This new funding will be used for a terminal expansion project to add adequate space for ticketing and hold rooms that meet requirements of the Americans with Disabilities Act (ADA).





## **Ensuring Access to Safe and Clean Drinking Water**

North Carolina unfortunately has had a long and tragic history with toxic water contamination, and many families are rightfully concerned about PFAS and other emerging contaminants in their drinking water. Senator Tillis has worked to ensure communities have clean water from the ground to the tap, which is why he led efforts to push the EPA to designate PFAS as a hazardous substance.

The Bipartisan Infrastructure Law takes major steps to provide all North Carolinians with access to safe and clean drinking water, making it the largest investment in clean water in American history. Senator Tillis worked to secure a \$61 million grant to address emerging contaminants like PFAS in North Carolina's drinking water, allowing communities to prioritize infrastructure and source water treatment for pollutants and to conduct water quality testing.

#### DID YOU KNOW?

In total, North Carolina is expected to receive **\$440 million** to support clean water infrastructure thanks to the Bipartisan Infrastructure Law.





## **Investments to Better Prepare** for Storms

North Carolina is no stranger to devastating storms and flooding that have tragically taken lives and destroyed entire communities.

Many of those communities have then faced bureaucratic delays that have prevented them from beginning mitigation projects immediately following a natural disaster. The Bipartisan Infrastructure Law takes these challenges into account, and many of our coastal towns will receive much-needed aid so they can invest more in resiliency to be better prepared for future natural disasters.



FAIR BLUFF AUTO INC

Thanks to the Bipartisan Infrastructure Law, North Carolina has already been awarded **\$144.2 million** for infrastructure resiliency, including flood mitigation investments that will allow the Army Corps of Engineers to deepen waterways and make our coast better prepared for future storms.

For a full breakdown of all projects, please visit: tillis.senate.gov/waterways

Beaufort Harbor, North Carolina



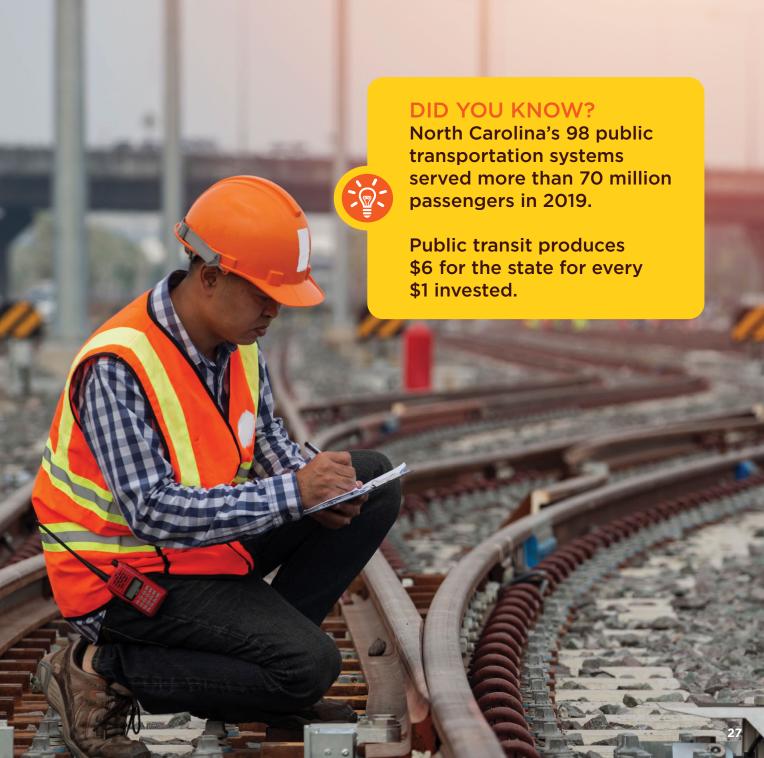
## ....

## **Improving North Carolina Transit**

Senator Tillis helped secure North Carolina's fair share of transit funding to modernize and expand services for residents in communities large and small across the state.

### **Breakdown of Allocation in North Carolina**

Asheville	\$4.9 Million
Charlotte	\$34.1 Million
Concord	\$3.2 Million
Durham	\$11.6 Million
Fayetteville	\$5.3 Million
Greensboro	\$7.8 Million
Hickory	\$2.8 Million
Raleigh	\$19.3 Million
Wilmington	\$3.8 Million
Winston-Salem	\$7.8 Million



## SUCCESS STORIES



## **Alligator River Bridge**

Senator Tillis secured a **\$110 million** grant from the U.S. Department of Transportation to replace the Alligator River Bridge on U.S. Highway 64 in Dare and Tyrrell Counties. The new bridge will be approximately 3.2 miles in length, with a vertical clearance of 65 feet to accommodate the navigational channel, and two 12-foot separate bicycle traffices from vehicle traffic.





Alligator River Bridge

#### DID YOU KNOW?

North Carolina has more than **1,500** bridges considered in "poor" condition.

### Improving Highway Safety and Commute Times in the Charlotte Metro Area

Cleveland and Gaston Counties received a **\$100 million** grant to fund a major project to widen a segment of I-85, add auxiliary lanes for interchanges, and replace a number of railroad bridges.

The project will improve driver safety and account for the region's fast-growing population that has contributed to significant traffic for commuters. As the *Gaston Gazette* reported, "[This is] welcome news for just about anyone in Gaston or Cleveland Counties who has ever been stuck in a I-85 traffic jam either going to work in Charlotte or coming home at night."

#### **DID YOU KNOW?**

According to the U.S. Census Bureau, the three North Carolina cities with the longest average one-way commute times are Charlotte (25.5 minutes), Durham (24 minutes), and Raleigh (23 minutes).

### Reducing Traffic in Western North Carolina

A major construction project aimed at reducing traffic congestion on 17 miles stretching across Interstate 26 received more than **\$47 million** from the Bipartisan Infrastructure Law.

As a resident engineer told the *Transylvania Times*, "It's no secret to anybody that lives in our area or who drives on I-26 that we have issues with congestion. People have to base their schedules around that. They need to leave for work earlier, or factor traffic when going to a doctor's appointment or a child's ballgame. This project will be more reliable for people getting to their destinations and will improve their lives because they're not sitting in traffic."

### DID YOU KNOW?

Since 2011, commute times have increased by **10.7%** in North Carolina.

On average, each NC driver pays \$500 per year in costs due to driving on roads in need of repair.





#### Why Participate in the Bipartisan Infrastructure Negotiations?

My main priority in taking part in this bipartisan group was to ensure it met the needs of our state, including investments in North Carolina's roads, highways, and bridges. I also wanted to ensure that the legislation did not include some of the progressive policies proposed by President Biden and some House members, including parts of the Green New Deal. I was pleased that the final product focuses on hard infrastructure and is a significant win for North Carolina.

#### How Is the Bipartisan Infrastructure Law Funded?

The \$550 billion in new infrastructure spending is responsibly paid for without raising any taxes. Funding streams include repurposing hundreds of billions of dollars of unspent COVID relief funds, and funding from states returning unused unemployment benefits provided during the COVID pandemic. Additionally, these infrastructure investments will generate billions in economic output for decades to come.

#### What About the Claims That Only a Small Percentage of the Funding Actually Goes Toward Infrastructure?

Those claims simply aren't true. This is a real infrastructure bill that funds hard infrastructure. You can see the spending breakdown on page 10. To believe this bill doesn't actually fund real infrastructure, one would also have to believe that real infrastructure doesn't include things like water infrastructure, the electrical grid, coastal resiliency, flood mitigation, broadband, airports, rails, public transit, and road safety.

#### Is This Infrastructure Law Part of the Biden Administration's "Inflation Reduction Act" Spending Plan?

No, the Bipartisan Infrastructure Law is completely different from the "Inflation Reduction Act," which was a partisan spending bill that contained numerous so-called "human infrastructure" policies including tax increases and Green New Deal regulations. I strongly opposed and voted against the Inflation Reduction Act.

## Does the Bipartisan Infrastructure Law Include a Mileage Tax?

No, there is no mileage tax or any other tax increase in the Bipartisan Infrastructure Law. It is worth noting that there have been robust debates about a mileage tax for the owners of electric cars because they pay no gas taxes, which are used by the government to repair roads. That means currently, owners of regular cars paying for the road damage caused by electric cars, while owners of electric cars pay nothing. This inherent unfairness is an issue that will eventually have to be addressed by Congress.

#### Does the Bipartisan Infrastructure Law Mandate Breathalyzers in Cars?

No, the claim that the bill requires breathalyzers or ignition interlock devices to be installed in cars is false. The mandate some are referring to is for a completely different safety technology that is intended to prevent car accidents. New cars will be required to include life-saving technology including emergency braking, crash avoidance systems, and other features that will help prevent serious injury during a collision.

## Does the Bipartisan Infrastructure Law Include the "Green New Deal"?

Absolutely not, it focuses on our core infrastructure needs. There was a false claim circulating that only a tiny fraction of this legislation supports core infrastructure, and the rest is "Green New Deal" excess spending. That is simply not true, and in order to believe this false claim, one would have to view investments in water infrastructure, the electrical grid, coastal resiliency, flood mitigation, broadband, airports, rails, public transit, and road safety as outside the definition of infrastructure. I would never support legislation that included the Green New Deal.

## INDEX OF PROJECTS ALREADY AWARDED OR APPROVED

As of July 2023



#### **Alamance County**

Burlington-Alamance Regional Airport	\$295,000
The money can be invested in runways, taxiways, safety and sustainability projects, as well as terminal, airport-transit connections and roadway projects	
<b>Wetland Mitigation</b> NC 119 relocation from I-85 Interchange to S of SR 1917	\$2,679,234
<b>Wetland Mitigation</b> NC 119 relocation from I-85 Interchange to S of SR 1917	\$301,115
Mebane Relocation Mebane - NC 119 relocation from I-40/I-85 TO US 70	\$243,801
<b>Bridge #10044 Over Jordan's Creek</b> Bridge Repair: Bridge #10044 over Jordan's Creek on SR 1768	\$197,145
<b>Signal System Upgrade</b> Upgrade Burlington-Graham signal system at various locations	\$188,592

#### **Anson County**

#### Anson County Airport: Jeff Cloud Field

The money can be invested in runways, taxiways, safety and sustainability projects, as well as terminal, airport-transit connections and roadway projects

#### Safety Improvements

Install superstreet at Lilesville US 74 and SR 1733

#### Wildfire Prevention

Community Wildfire Defense Grant program which helps communities plan for and mitigate wildfire risks as the nation faces an ongoing wildfire crisis

#### Ashe County

#### Ashe County Airport

The money can be invested in runways, taxiways, safety and sustainability projects, as well as terminal, airport-transit connections and roadway projects

#### **Highway Planning and Construction**

US 221 from US 221 BYP to US 221 BUS/NC 88 in Jefferson as well as terminal, airport-transit connections, and roadway projects

#### \$159,000

#### \$964,761

#### \$151,135

#### \$159,000

#### \$159,952

#### **Avery County**

#### Avery County Airport: Morrison Field

\$159,000

\$118,935

The money can be invested in runways, taxiways, safety and sustainability projects, as well as terminal, airport-transit connections and roadway projects

#### Wildfire Prevention

Community Wildfire Defense Grant program which helps communities plan for and mitigate wildfire risks as the nation faces an ongoing wildfire crisis

#### **Beaufort County**

#### Michael J. Smith Field Airport

The money can be invested in runways, taxiways, safety and sustainability projects, as well as terminal, airport-transit connections and roadway projects

#### Washington-Warren Airport

The money can be invested in runways, taxiways, safety and sustainability projects, as well as terminal, airport-transit connections and roadway projects

#### Safety Improvements

Construct a superstreet: US 264 at SR 1410 (VOA Rd)

#### Safety Improvements

Construct roundabout on US 264 at NC 32

#### Safety Improvements

Construct a superstreet: US 264 from approx. 800' E of SR 1311 (Asbury Church Rd) to approx. 1600' W of SR 1327 (Neck Rd) near SR 1522 (Lizzard Slip Rd)

#### Safety Improvements

Convert highway to 4 lane divided superstreet: US 264 between 1,600' W and 2,400' E of SR 1327 (Neck Rd) near Beaufort Community College

#### **Bridge Replacement**

Replace Bridge over the Norfolk Southern Railroad on US 17

#### \$295,000

#### \$159,000

#### \$710,100

#### \$401,400

#### \$328,500

#### \$243,000

#### \$218,431

#### **Bladen County**

#### Curtis L Brown Jr. Field

\$159.000

The money can be invested in runways, taxiways, safety and sustainability projects, as well as terminal, airport-transit connections and roadway projects

#### **Bladen County Schools**

\$1.975.000

Clean School Bus Program Rebate to replace old school buses with zero-emission buses

#### **Brunswick County**

#### Cape Fear Regional Jetport/ Howie Franklin Field - SUT

\$295,000

The money can be invested in runways, taxiways, safety and sustainability projects, as well as terminal, airport-transit connections and roadway projects

#### Odell Williamson Municipal - 60J

\$159,000

The money can be invested in runways, taxiways, safety and sustainability projects, as well as terminal, airport-transit connections and roadway projects

#### Highway Planning and Construction

\$43,597,640

\$7,086,647

Drainage, Paving, Grading, Structures and Signals: NC 211 from SR 1500 (Midway Rd) to NC 87

#### **Highway Planning and Construction**

US 17 (Wilmington BYP) from SR 1430 (Cedar Hill Rd) US 421 North of Wilmington

#### **Brunswick County Continued**

#### **Highway Planning and Construction**

US 17 (Wilmington BYP) from US 74/76 East of Malmo in Brunswick County to SR 1430 (Cedar Hill Rd)

#### Bridge Replacement

Replace Bridge #190040 over Mills Creek on SR 1515 (Old Mill Creek Rd SE)

#### Safety Improvements

Facilities for Pedestrians/Bicycles: Leland - Old Fayetteville Rd at the corner of the Leland Town Hall Campus; sidewalks and multi-use paths

#### Safety Improvements

US 17 and SR 1165 (Thomasboro Rd)/SR 1304 (Pea Landing Rd)

#### Leland Comprehensive Safety Action Plan \$80.000

The funding will be used by the Town of Leland to implement a roadway safety plan to reduce roadway fatalities

#### \$3.719.196

#### \$2,020,000

#### \$1,682,985

#### \$820,834

#### **Buncombe County**

#### Asheville Regional - AVL

#### \$35,000,0000

This project will replace a 61-year-old air traffic control tower with a new, expanded facility, enabling increased terminal capacity and improving airfield safety

#### Asheville Regional - AVL

#### \$4,309,300

The money can be invested in runways, taxiways, safety and sustainability projects, as well as terminal, airport-transit connections and roadway projects

## Highway Planning and Construction\$47,276,726Drainage grading paying signal and structures 1.26 ED US 25 PUS (Exit 44)

Drainage, grading, paving, signal, and structures, I-26 FR US 25 BUS (Exit 44) to NC 280 (Exit 40)

#### Highway Planning and Construction\$16,587,342

Pavement rehabilitation on I-40 from mile marker 50 to mile marker 50

#### Highway Planning and Construction\$7,936,259

NC 63 FM SR 1615 to West SR 1615 to West SR 1004 Northwest Asheville

#### Highway Planning and Construction\$7,189,208

NC 63 FM SR 1615 to West SR 1615 to West SR 1004 Northwest Asheville

## Highway Planning and Construction\$6,959,543Pavement rehabilitation on I-40 from mile marker 55 to mile marker 67.5

Highway Planning and Construction\$5,630,116

Interchange: I-26 at the NC 191

#### **Buncombe County Continued**

#### Low or No Emission - City of Asheville

The City of Asheville will receive funding to buy hybrid electric buses and replacement battery packs for existing hybrid buses, support a service expansion along a route that connects Asheville's central business district to the regional airport

#### **Highway Planning and Construction**

Interchange: I-40 at SR 1228 (Liberty Rd); at 19-23/NC 151 to SR 1224 (Monte Vista Rd)

#### Wetland Mitigation

NC 63 (Leicester Hwy) from SR 1615 (Gilbert Rd) to West of SR 1004 (Newfound Rd)

#### Blue Ridge Parkway Improvements

Project Np-Blri Pvt Pres FY 22(1): the project consists of thin lift asphalt overlay of roadways, overlooks, and parking areas along the Blue Ridge Pkwy from MP 394.67 to MP 469.50; the work includes asphalt patching, crack cleaning and sealing

#### Blue Ridge Parkway Improvements

Project Np Blri 2J18, 2R21: the project consists of performing maintenance repairs on four bridges on the Blue Ridge Pkwy; the work includes replacement of bridge bearings, and other miscellaneous work

#### Highway Planning and Construction

New route from I-26 to US 19-23

#### \$4,291,650

#### \$3,319,400

#### \$2,313,162

#### \$2,132,455

#### \$1,687,290

#### \$1,600,000

#### **Buncombe County Continued**

#### Wetland Mitigation

Upgrade interchange and wetland mitigation in Buncombe County: on the I-26 at the NC 191 (Brevard Rd) interchange and mitigation charges for permits in FY 18 (French River Basin)

#### Sidewalk and Crossing Construction \$698,608

New Leichester Hwy from city limits to Patton Ave in Asheville

#### Sidewalk and Crossing Construction \$680,000

New Leichester Hwy from city limits to Patton Ave in Asheville

#### **Pedestrian Improvements**

Buncombe County will receive funding to construct sidewalks from Onteora Blvd; Lincoln Ave to Raleigh Rd

#### **Highway Planning and Construction**

Structure rehabilitation on I-40 from MP 46 to MP 50 on I-40

#### Safety Improvements

Construct sidewalks in Asheville from Onteora Blvd; Lincoln Ave to Raleigh Rd

#### Safety Improvements

Installing curbs ramps/sidewalks and signal upgrades: US 70 (Tunnel Rd) at Old Chunns Cove Rd, US 74 ALT (S Tunnel Rd) at Main Mall entrance, and US 74 ALT (S Tunnel Rd) at the Lower Mall entrance

#### **Buncombe County Continued**

#### Safety Improvements

Install high visibility crosswalk and pedestrian/signal upgrades: Asheville SR 1332 (N Louisiana Ave) at SR 1338 (Emma Rd)

#### Safety Improvements

Install high visibility crosswalk and pedestrian/safety upgrades: Asheville – US 19/23/74 ALT (Patton Ave) at US 19/23 BUS (Haywood Rd)/SR 1319 (Johnston Rd)

#### . . . . . . . .

\$340,000

\$572,000

\$500,000

\$942,418

\$192,600

#### \$126,000

#### \$103,500

#### **Burke County**

#### **Foothills Regional - MRN**

The money can be invested in runways, taxiways, safety and sustainability projects, as well as terminal, airport-transit connections and roadway projects

#### **Bridge Replacement**

Replace Bridge #230099 over the southern railroad tracks on US 64/US 70

#### Bridge Replacement

Replace Bridge #237 over Rock Creek on SR 1913

#### Safety Improvements

Install long life pavement markings in Div 13 - various secondary routes in Burke, Mitchell, Rutherford, and Yancey Counties

#### **Highway Planning and Construction**

Morganton - SR 1922 - SR 1924 from I-40 to NC 18

#### **Highway Planning and Construction**

Upgrading guardrails from US 64/NC 18 from NC 181 to the Caldwell County line

#### **Cabarrus County**

#### **Concord-Padgett Regional - JQF**

The money can be invested in runways, taxiways, safety and sustainability projects, as well as terminal, airport-transit connections and roadway projects

#### **Highway Planning and Construction**

I-85 South of SR 2894 (Speedway-Concord Mills Blvd) Mecklenburg County/NC 73 Cabarrus County

#### Safety Improvements

Construct intersection improvements at SR 1394 (Poplar Tent Rd) at SR 1449 (Harris Rd) intersection

#### Low or No Emission - City of Concord

The City of Concord will receive funding to buy a hybrid electric bus to replace an older vehicle that has exceeded its useful life, which will support service reliability and lower maintenance costs while also reducing emissions

#### **Highway Planning and Construction**

Major widening: ITS for 13802A

#### Bridge Replacement

Replace Bridge #00000000250057 and #00000000250059 over Irish Buffalo Creek on US 29/601

#### Safety Improvements

Install a reduced conflict intersection (RCI) with unsignalized bulb-outs in midland - NC 24/27 and SR 1120 (Bethel School Rd)

\$112,500

\$610,400

\$159,000

\$2,560,000

\$1,464,260

\$1,440,000

#### \$1,832,642

#### \$6,764,282

#### \$1,368,000

#### \$713.813

#### \$497.600

#### \$399.400

#### \$270.900

#### **Cabarrus County Continued**

#### **Highway Planning and Construction**

\$240,000

I-85 from South of SR 2894 (Concord Mills/Bruton Smith Blvd) to NC 73 in Cabarrus County)

#### Safe Streets for All Action Plan Grant to Kannapolis \$160,000

Comprehensive safety study for the City of Kannapolis

#### **Caldwell County**

#### Highway Planning and Construction

US 321 from US 70 Hickory to US 64/NC 18-20 Lenoir

#### **Highway Planning and Construction**

Lenoir - SR 1001 (Connelly Springs Rd) US 321A (Norwood St) SR 1712 (Oak Hill School Rd)

#### **Brownfields Project**

Brownfields grant for the City of Lenoir to be used to assess, clean up and redevelop underutilized properties while protecting public health and the environment

#### **Highway Planning and Construction**

Superstreet on US 321 from SR 1108 (Mission Rd)

#### **Bridge Replacement**

Replace Bridge #270367 on US 321 SB over Lake Hickory

#### **Highway Planning and Construction**

Superstreet on US 321 from SR 1809 (Pine Mountain Rd)

#### **Highway Planning and Construction**

Upgrade intersection to superstreet on US 321 from SR 1160 (Mount Herman Rd)

#### \$1,552,956

#### \$1,056,509

#### \$500,000

#### \$440,000

\$400,000

\$400,000

\$138,083

#### **Carteret County**

#### **Highway Planning and Construction**

\$7,200,000

\$4,333,916

US 70 existing lanes/radio island to US 70 North of Beaufort near SR 1429 (Olga Rd)

#### Bridge Replacement

Replace bridge at SR 1335 (Island Rd), replace lift span on Bridge #73 and #96 over the straits of Harkers Island

#### **Bogue Inlet and Channel**

Dredging and surveys

#### Safety Improvements

Morehead City - US 70 (Arendell St) at SR 1237 (Harris St); Industrial Dr/Crystal Coast Plaza Shopping Center; Revise traffic signals and construct positive offset for westbound turn lane at Industrial Dr

#### **Highway Planning and Construction**

US 70 four lanes at Radio Island/US 70 North of Beaufort near SR 1429 (Olga Rd)

#### **Beaufort Harbor**

Dredging and surveys

#### Waterway Connecting Pamlico Sound and Beaufort Harbor

Dredging and surveys

#### **Carteret County Continued**

Morehead City Harbor

Turbidity monitoring

#### **Caswell County**

#### Safety Improvements

Realignment and other intersection improvements on NC 87 at SR 1144 (Browns Chapel Rd) at SR 1142 (Brown Rd)

\$643,500

\$1,040,000

\$607,442

\$520,000

#### \$30.000

#### \$207,000

#### Catawba County

#### **Hickory Regional - HKY**

\$295,000

\$6,086,903

\$2,476,000

The money can be invested in runways, taxiways, safety and sustainability projects, as well as terminal, airport-transit connections and roadway projects

#### **Bridge Replacement**

Replace Bridge #367: Proposed widening on US 321 from US 70 in Hickory to US 321A (Combined W/B-4550)

#### Highway Planning and Construction

Facilities for Pedestrians/Bicycles: Multi-use path for Book Walk S from Ridgeview to Walmart

#### **Highway Planning and Construction**

\$1,420,000

\$570,992

\$400,000

Facilities for Pedestrians/Bicycles: Multi-use path for city walk to the Ridgeview Library

#### **Rehab and Restoration**

I-40 from Bridge #172 and #172 over 4th Ave to East of NC 115

#### Safety Improvements

Add turn lanes and make signal improvements at 16th St (Sandy Ridge Rd), 29th Ave NE, and 21st S Ave NE

#### Bridge Replacement

60

Proposed widening to replace Bridge #367: US 321 from US 70 in Hickory to US 321A (combined w/B-4550: to replace Bridge #270367 over Catawba River on US 321)

#### **Catawba County Continued**

#### Highway Planning and Construction

NC 16 North of SR 1801 (Claremont Rd) North of SR 1814 (Caldwell Rd)

#### Rehab and Restoration

Intersection improvements on UR 70 at SR 1358 (4th St Dr SW)

#### Highway Planning and Construction Bridge #350034 over Falling Creek on SR 1404

### Highway Planning and Construction

NC 16 North of SR 1814 (Caldwell Rd) SR 1895 (Tower Rd)

#### Highway Planning and Construction

SR 1005 (Startown Rd) at SR 1165 (Settlemyre Bridge Rd)

#### \$399,761

## \$340,000 of SR 1814 (Caldwell Rd) \$256,000 58 (4th St Dr SW) \$138,427 4 (Tower Rd) \$109,979

61

#### **Chatham County**

#### Siler City Municipal - SCR

#### \$159,000

\$2,288,000

The money can be invested in runways, taxiways, safety and sustainability projects, as well as terminal, airport-transit connections and roadway projects

#### B. Everett Jordan Dam and Lake

Replacement of internal settlement gauge and concrete edges of groin ditches, piezometer rehab and maintenance, removal of woody vegetation from spillway, and rehabilitation of outflow conduit concrete and dam instrumentation integration

#### B. Everett Jordan Dam and Lake

\$840,000

\$690.263

\$126,400

Design and fabrication of additional outflow stoplogs, plans and specs for toe drain system repair, and replacement of tower ladder system

#### Safety Improvements

Install long life pavement markings, various secondary roads in Div 8 in Chatham and Lee Counties

#### **Highway Planning and Construction**

Construct ADA ramps at various locations in Chatham and Randolph Counties

#### **Cherokee County**

#### Western Carolina Regional - RHP

The money can be invested in runways, taxiways, safety and sustainability projects, as well as terminal, airport-transit connections and roadway projects

#### Safety Improvements

Install long-life pavement markings for various two-lane secondary and primary routes in Cherokee, Jackson, and Macon Counties

#### Eastern Band of Cherokee Indians

Create an interagency planning collaboration to conserve rare and culturally significant species within the greater Eastern Band of Cherokee Indians ancestral landscape

#### Highway Planning and Construction

US 19/129 in Cherokee County from Georgia state line to US 64

#### Wildfire Prevention

Community Wildfire Defense Grant program which helps communities plan for and mitigate wildfire risks as the nation faces an ongoing wildfire crisis

#### \$159,000

#### \$2,659,500

#### \$290,730

#### \$265,645

#### \$235,660

#### **Chowan County**

#### **Northeastern Regional - EDE**

\$159,000

\$738,000

\$360,000

\$240,000

\$70,635

The money can be invested in runways, taxiways, safety and sustainability projects, as well as terminal, airport-transit connections and roadway projects

#### Safety Improvements

Realigning intersection at NC 32/37 (Haughton Rd), NC 32 (Poplar Neck Rd), and SR 1108 (Indian Trail Rd)

#### **Highway Planning and Construction**

ADA ramp installation and retrofit

#### **Highway Planning and Construction**

ADA ramp installation and retrofit

#### **Clay County**

#### Wildfire Prevention

Community Wildfire Defense Grant program which helps communities plan for and mitigate wildfire risks as the nation faces an ongoing wildfire crisis

#### **Cleveland County**

#### Shelby-Cleveland County Regional - EHO

The money can be invested in runways, taxiways, safety and sustainability projects, as well as terminal, airport-transit connections and roadway projects

#### Kings Mountain Lithium Materials Processing Plant \$149,658,312

Construction of a new, commercial-scale US-based lithium processing plant in Kings Mountain, which will serve as a cornerstone of the nation's lithium battery supply chain and support hundreds of jobs

## Highway Construction in Cleveland and Gaston Counties

Infrastructure for Rebuilding America (INFRA) grant: Widen a segment of I-85 from six to eight lanes, add auxiliary lanes for interchanges

#### **Highway Planning and Construction**

US 74 from West of SR 1314 (Houle Rd) to West of NC 226

#### Highway Planning and Construction

W of NC 150 to existing US 74 W of SR 2238 (Long Branch Rd)

#### **Highway Planning and Construction**

Construct ADA ramp upgrades for areas with populations greater than 5K in Div 12

#### Highway Planning and Construction

US 74 BYP FR West of NC to West of NC 150

64

#### \$159,000

#### \$100,000,000

#### \$2,787,784

#### \$755,200

#### \$771,952

#### \$662,048

#### **Cleveland County Continued**

#### Safety Improvements

\$192,748

Installing active warning devices at SR 2238 (Long Branch Rd) and Norfolk Southern Crossing 716275N

## Safe Streets for All Action Plan Grant to Boiling Springs

\$160,000

\$159,000

\$3.555.000

Comprehensive safety study for the Town of Boiling Springs

#### **Columbus County**

#### **Columbus County Municipal - CPC**

The money can be invested in runways, taxiways, safety and sustainability projects, as well as terminal, airport-transit connections and roadway projects

#### **Columbus County Schools**

Clean School Bus Program Rebate to replace old school buses with zero-emission buses

#### **Highway Planning and Construction**

Widening on US 701 BYP (Madison St/Powell Blvd) FR SR 1437 (Virgil Ave) to US 74/76

#### Safety Improvements

Grading, drainage, paving, and signal on US 74 from SR 1824 (Water Tank Rd) to just East of the Brunswick County line

#### **Columbus County Continued**

#### Safety Improvements

Construct a superstreet on US 74 from 150' West of SR 1836 (Byrdville Freeman Rd) to approximately 1800' East of SR 1845 (Money Hole Rd)

#### **Highway Planning and Construction**

US 701 BYP (Madison St/Powell Blvd) from SR 1166 (Pleasant Plains Rd) to SR 1437 (Virgil St)

#### **Highway Planning and Construction**

Convert at grade intersection to interchange at US 74/76 FR SR 1001 (Hallsboro Rd)

#### **Rehab and Restoration**

Payment rehab on US 74 (future I-74) from West of NC 214 to East of SR 1740 (Fire Tower Rd/Old Lake Rd)

#### \$1,367,805

\$1,680,000

φ1,307,60

#### 66

#### \$927,000

#### \$519,596

#### \$470,981

#### \$240,000

#### **Craven County**

#### **Coastal Carolina Regional - EWN**

\$5,000,000

This grant funds a portion of terminal expansion and improvements to the passenger and bag areas

#### Coastal Carolina Regional - EWN \$1,447,441

The money can be invested in runways, taxiways, safety and sustainability projects, as well as terminal, airport-transit connections and roadway projects

Highway Planning and Construction US 70 Havelock BYP/N Pinegrove/N Carteret CO LI	\$10,104,248
Highway Planning and Construction US 70 Havelock BYP/N Pinegrove/N Carteret CO LI	3,575,906
<b>Highway Planning and Construction</b> Planning and environmental studies for US 70 Slocum Rd at Che Military Base	<b>\$1,195,706</b> erry Point
Highway Planning and Construction	\$410,072

Interchange from US 70 to Slocum Rd at the Cherry Point Military Base

#### Highway Planning and Construction\$240,000

Construct ADA curb ramps at 5 municipalities in Craven and Pamlico Counties

#### **Cumberland County**

#### Fayetteville Regional/Grannis Field - FAY

The money can be invested in runways, taxiways, safety and sustainability projects, as well as terminal, airport-transit connections and roadway projects

#### **Highway Planning and Construction**

New Route: Outer loop from South of SR 1118 (Parkton Rd) to South of SR 1003 (Camden Rd) - Combined W/U-2519AA; Outer Loop from I-95 to South of SR 1118 (Parktown Rd) in Robeson County

#### **Highway Planning and Construction**

Fayetteville - Outer loop FR South of SR 1003 (Camden Rd) to South of SR 1104 (Strickland Bridge Rd)

#### **Highway Planning and Construction**

Fayetteville - Outer loop FR South of US 401 to South of SR 1400 (Cliffdale Rd)

#### Highway Planning and Construction

Grading, drainage, paving, signals, retaining walls, structure, resurfacing, noise walls, and culverts by contract on Fayetteville-US 401 (Raeford Rd), East of US 401 BYP (Skibo Rd), and SR 1007 (All-American Fwy)

#### **Highway Planning and Construction**

Major widening of US 401 (Raeford Rd) from Old Raeford Rd to East of Bunce Rd

#### **Highway Planning and Construction**

Major widening by constructing a multi-lane divided facility on SR 1003 (Camden Rd) from Fayetteville Outer Loop to NC 59 (Hope Mills Rd)

#### \$2,142,598

#### \$59,391,881

#### \$23,621,502

#### \$22,489,306

#### \$11,000,171

#### \$8,934,742

#### \$2,103,207

#### **Cumberland County Continued**

#### Safety Improvements

Construction of a median with left-overs on NC 59 (Hope Mills Rd) from NC 162 (George Owen Dr) to SR 1003 (Camden Rd)

#### Installation

Installation for electrical line distribution project at Fayetteville, NC - Fay Eld

#### **Highway Planning and Construction**

Drainage, paving, grading, signals, signing, and structure by contact on Bridge #22 over I95B/US 301 on NC 59

#### Wetland Mitigation

Highway Planning and Construction: mitigation FY17, Fayetteville outer loop from S of US 401 to S of SR 1400 (Cliffdale Rd)

#### Safety Improvements

Intersection improvements on SR 1006 (Person St) from US 301/ I-95 (Eastern Blvd) to 100' East of Water St

#### **Highway Planning and Construction** \$520,670

NC 210 (Murchison Rd) from US 401 BYP to Bernadine St

#### Wetland Mitigation

Wetland Mitigation FY17, US 401 (Raeford Rd) from W of Hampton Oaks Dr to E of Fairway Dr)

#### **Cumberland County Continued**

#### **Highway Planning and Construction**

Fayetteville - Outer loop FR South of SR 1104 (Strickland Bridge Rd) to South of US 401

#### City of Fayetteville

Fayetteville Safe Streets for All Action Plan

#### **Highway Planning and Construction**

Construct ADA compliant curb ramps at various locations

#### Low or No Emission - City of Fayetteville \$280.500

The City of Fayetteville will receive funding to buy propane-powered light transit vehicles dedicated to ADA paratransit service to replace diesel vehicles that have exceeded their useful life

#### **Highway Planning and Construction**

NC 53 (Cedar Creek Rd) FR West of I-95 to East of I-95

#### Bridge Replacement

Replace Bridge #116 over CSX railroad, North-South railroad land Hillsboro St on NC 24-87-02

#### Bridge Replacement

Replace Bridge #44 over Sandy Creek on SR 2030

#### Safety Improvements

Widen turn lanes: SR 1108 (Lakewood Dr) at Middleton Ct and Lullwater Dr

#### \$1,252,800

\$1,203,083

\$1,163,251

\$624,600

\$442,700

\$1,056,319

#### \$417.776

#### \$404,867

#### \$359,955

#### \$245,88

#### \$236,501

#### \$221,222

#### \$170.736

# **Currituck County**

### **Currituck County Regional - ONX**

\$159,000

The money can be invested in runways, taxiways, safety and sustainability projects, as well as terminal, airport-transit connections and roadway projects

### Atlantic Intracoastal Waterway

\$4,552,000

Dredging and surveys

### Safety Improvements

\$180,000

Construct U-Turn bulb-outs and modify the intersection of US 158 and Edgewater Rd

# **Dare County**

### **Alligator River Bridge**

This award will support the construction of a modern, high-rise, fixed-span bridge that will improve travel times and safety, for cars, bikes, and pedestrians, along a primary East-West route in Northeastern North Carolina between I-95 and the Outer Banks

### **Dare County Regional - MQI**

The money can be invested in runways, taxiways, safety and sustainability projects, as well as terminal, airport-transit connections and roadway projects

### **Billy Mitchell - HSE**

The money can be invested in runways, taxiways, safety and sustainability projects, as well as terminal, airport-transit connections and roadway projects

### First Flight - FFA

The money can be invested in runways, taxiways, safety and sustainability projects, as well as terminal, airport-transit connections and roadway projects

### **Highway Planning and Construction**

Paving by contract, drainage, and grading on Kill Devil Hills-SR 1217 (Collington Rd) from US 158 to the dead end

### Bridge Replacement

Long-term improvements and replacing the bridge on NC 12

### **Bridge Replacement**

Replace Bridge #11 over Oregon Inlet on NC 12

### \$110.000.000

### \$159.000

### \$110,000

### \$110,000

### \$17,688,193

### \$16,856,449

### \$8,259,914

# **Dare County Continued**

### Manteo (Shallowbag) Bay

Dredging and surveys

### **Stumpy Point Bay**

Dredging, surveys, and turbidity monitoring

### Bridge Replacement

Coastal Monitoring Program - Associated with the Basnight Bridge (Bonner Bridge) and NC 12 transportation management plan - Replace Bridge #11 over the Oregon Inlet on NC 12

### **Avon Harbor**

Dredging and surveys

### **Rollinso Channel**

Dredging, surveys, and turbidity monitoring

### Highway Planning and Construction

Drainage, grading, and paving by contact on Kill Devil Hills-SR 1217 (Collington Rd) from US 158 to the dead end

### Highway Planning and Construction

Bridge #550011 (Herbert C. Bonner Bridge) over the Oregon Inlet on NC 12

### \$6,400,000

\$2,580,000

### \$1,879,648

\$1,603,000

\$1,430,000

\$1.076.290

\$497.918

Davidson County

### Davidson County - EXX

The money can be invested in runways, taxiways, safety and sustainability projects, as well as terminal, airport-transit connections and roadway projects

### Highway Planning and Construction

Construct ADA Ramps for Div 9 in Davidson County

### **Highway Planning and Construction**

Pavement rehabilitation on I-85 FR SR 20255 (Squire Bowers Rd) to .3 mile North of NC 109 in Thomasville

### Safety Improvements

SR 3346 (S Main St) at SR 3158 (Anna Lewis Dr)/SR 1298 (Grimes Blvd); SR 3346 (S Main St) at relocated SR 3157 (Brian Center Dr); SR 3157 (Brian Center Dr) at SR 1298 (Grimes Blvd); Angle crash pattern, traffic signal

### Safety Improvements

I-85 BUS FR SR 1797 (Evans Rd) to SR 1963 (Moose Lodge Rd)

### **Highway Planning and Construction**

Various Div 9 transportation alternatives program in Davidson County

### **Highway Planning and Construction**

Upgrade ADA ramps at various locations in Div 9

### \$295,000

### \$1,463,847

### \$777,564

### \$465,923

### \$421,108

### \$247,642

### \$120,000

### **Davie County**

### **Highway Planning and Construction**

\$6,986,981

\$4,920,250

\$2,724,630

Pavement rehabilitation on I-40 (Davie County) from DR 1436 (Pinebrook School Rd) to West of NC 801

### Highway Planning and Construction

Pavement rehabilitation 1 mile E I-40 East of SR 1143 to .7 mile East of US 601, drainage, paving, grading

### Highway Planning and Construction

I-40 .3 mile West of NC 801 Davie County to .4 mile West of SR 1122 (Summerset Dr) Forsyth County

### Bridge Replacement

\$1,548,750

\$1,310,265

Bridge #590037 over I-40 on NC 801

### Safety Improvements

Yadkin and Davie Counties: install long life pavement markings on various secondary routes (approximately 73 miles in total) along various secondary routes

### Wetland Mitigation - Davie and Forsyth Counties \$444,872

I-40 from just West of NC 801 in Davie County to SR 1101 (Harper Rd) in Forsyth County; Initial mitigation charges for permits in FY 18

# **Duplin County**

### **Duplin County - DPL**

The money can be invested in runways, taxiways, safety and sustainability projects, as well as terminal, airport-transit connections and roadway projects

### Henderson Field - ACZ

The money can be invested in runways, taxiways, safety and sustainability projects, as well as terminal, airport-transit connections and roadway projects

### **Highway Planning and Construction**

Pavement and bridge rehabilitation on I-40 from East of the Duplin County Line (mile marker 360) to West of US 117 (mile marker 389.5)

### **Bridge Replacement**

Replace Bridge #201 over Island Creek on SR 1946

### **Bridge Replacement**

Replacement Bridge #187 over Back Swamp on SR 1828 (Cypress Creek Rd)

### **Bridge Replacement**

Replace Bridge #52 over Rock Fish Creek on SR 1135 (Providence Church Rd)

### \$159,000

### \$159,000

### \$14,225,332

### \$1,280,020

### \$258,000

### \$168,000

# **Durham County**

### **Highway Planning and Construction**

\$6,450,683

\$5.745.600

Major widening, US 15/501 at SR 1116 (Garrett Rd) and convert at-grade intersection to interchange

### Low or No Emission - City of Durham

The City of Durham will receive funding to buy battery electric buses to replace older diesel vehicles that have exceeded their useful life

### **Traffic Management**

Upgrade ITS/signal system in Durham County

### **Discovery Charter School**

Clean School Bus Program Rebate to replace old school buses with zero-emission buses

### Falls Lake

Installation of fabricated service and emergency gates and replace and upgrade piezometers

### **Pedestrian Improvements**

Bike/pedestrian improvements, Durham/Chapel-Hill SR 2220 (Old Durham Chapel Hill Rd) SR 1113 (Pope Rd)/SR 1116 (Garrett Rd)

### **Traffic Management**

Upgrade ITS/signal system for City of Durham

### ifo

\$3,393,255

\$2,370,000

\$2,250,000

\$1,017,986

\$1,007,025

Improved traffic operations at intersections on US 501 at Garrett Rd, US 501 BUS at Westgate Dr, US 501 BUS at Tower Blvd, US 501 BUS at Shannon Rd

### Safety Improvements

Safety Improvements

**Pedestrian Improvements** 

safety action plan

Construct turn lane, NC 98 at SR 1919 (Lynn Rd)

**Durham County Continued** 

### Safety Improvements

Construct roundabout in Durham County, SR 1815/1917 (Mineral Springs Rd) at Pleasant Dr

### **Highway Planning and Construction**

Durham - NC 55 (Alston Ave) from NC 147 (Buck Dean Fwy) to US 70 Business/NC 98 (Hollway St) Miles: 1.000/Kilometers: 1.609

### **Pedestrian Improvements**

Facilities for Pedestrians/Bicycles in Durham County, construct sidewalks on both sides from Kangaroo Dr to US 70 BUS (Hillsborough Rd) and on one side from Hillsborough Rd to Sprunt Ave

### Highway Major wide

### DCHC MPO Safe Streets and Roads for All Action Plan \$400,000

The award will be used by the City of Durham to develop a comprehensive

### \$284,616

Add bike lanes and pedestrian improvements, Durham NC 751/SR 1183/2220/ Non-System (University Dr) from SR 1116 (Garrett Rd) to SR 1158 (Cornwallis Rd)

### \$241,505

### \$193,500

### \$139,500

### \$136,000

### \$120,000

# **Edgecombe County**

### Rocky Mount-Wilson Regional - RWI

\$295,000

\$1,682,013

The money can be invested in runways, taxiways, safety and sustainability projects, as well as terminal, airport-transit connections and roadway projects

### Safety Improvements

Realign intersection to improve skew angle and superelevation, NC 11/122 between .18 mile South of SR 1006 (Bullock School Rd) and .32 MIN of SR 1006 (Bullock School Rd)

### **Pedestrian Improvements**

Sidewalks, Town of Tarboro pedestrian connectivity plan along W Wilson St and N Main

# **Forsyth County**

### Smith Reynolds - INT

The money can be invested in runways, taxiways, safety and sustainability projects, as well as terminal, airport-transit connections and roadway projects

### **Highway Planning and Construction**

### \$10,785,853

\$7,371,797

\$295.000

Winston-Salem Northern Beltway (eastern section, future I-74) from US 150 to I-40 BUS/US 421

### **Rehab and Restoration**

Bridge and pavement rehab: Winston-Salem I-40 from .3 mile of SR 3153 (Hanes Mall Blvd) to .9 mile East of NC 150 (Peters Creek Pkwy) and SR 2747 (Clemmonsville Rd) to the Guilford County line

# **Forsyth County Continued**

### Highway Planning and Construction

New Route: drainage, grading, paving, structures, signals, ITS by contract in Winston-Salem Northern Beltway Interchange at US 52

### **Highway Planning and Construction**

New Route: future I-74, Winston-Salem Northern Beltway eastern section from US 421/NC 150/I-40 BUS to US 158; stream relocation

### Long Branch Trail Extension

The project will construct an approximately 1.2 mile extension on the Long Branch Trail along the NCDOT Rail corridor from MLK Jr Dr to 25th St; the project will help reduce pedestrian and bicycle-related crashes in a known crash hot-spot

### Highway Planning and Construction

Winston-Salem Northern Beltway Eastern Section (Future I-74) US 311- I-40

### Bridge Replacement

Replace Bridge #670243 over NC 150 in Winston-Salem on Salisbury Ridge Rd

### **Highway Planning and Construction**

New Route: Winston-Salem Northern Beltway interchange at US 52 drainage, paving, grading, structures, signals, ITS by contract

### \$823,240

### \$7,256,494

### \$6,977,732

### \$6,000,000

### \$5,866,179

### \$4,495,648

### \$3,829,786

# **Forsyth County Continued**

### Bridge Replacement

Bridge replacement in Forsyth County (Bridges #178, #269, #278, #286, #288, #291, #293, #305, #312, #313, #336, US 158/421, NC 150, I-40 BUS West of 4th St to East of Church St (COMB W/C-5620A; BUS 40 multi-use path)

### **Highway Planning and Construction**

New Route: Winston-Salem Northern Beltway from US 311 to US 158

### **Highway Planning and Construction**

New Route: Winston-Salem Northern Beltway interchange at US 52 drainage, paving, grading, structures

### **Highway Planning and Construction**

\$1.378.595

\$1,350,055

\$909,757

\$686.892

\$3,008,004

\$1.702.015

\$1,577,929

New Route: northern bound eastern section (future I-74) from I-40 BUS/US 421: drainage, grading, paving, signals, structures

### **Highway Planning and Construction**

Winston-Salem Northern Beltway (eastern section) from I-40 Business/US 421 to US 158

### **Highway Planning and Construction**

Design Build: Winston-Salem Salem Creek/SR 4326 (Rams Dr, Formerly Stadium Dr) SR 4325 (MLK Jr Dr)

### Highway Planning and Construction

Winston-Salem Northern Beltway from NC 67 to South of US 52

# **Forsyth County Continued**

### **Bridge Replacement**

Replace Bridge #670243 over NC 150 in Winston-Salem on Salisbury Ridge Rd

### Wetland Mitigation - Forsyth and Davie Counties \$444.872

I-40 from just W of NC 801 in Davie County to SR 1101 (Harper Rd) in Forsyth County; Initial mitigation charges for permits in FY 18

### Safety Improvements

Construct directional left-overs and improve left turn offset, SR 4000 (University Pkwy) at Cherry St in Winston-Salem

### Village of Clemmons: Safe Streets and Roads for All Action Plan

The award will be used by the Village of Clemmons to develop a comprehensive safety action plan

### **Pedestrian Improvements**

Construct roundabout in Lewisville - SR 1308 (Lewisville-Vienna Rd) at SR 1348 (Robinhood Rd)

### **Pedestrian Improvements**

Construct sidewalks and crosswalks in Clemmons - SR 1101 (Harper Rd) between Jerry Long YMCA on Peacehaven Rd to Roundabout West of Frank Morgan **Elementary School** 

### \$500.800

### \$186,480

### \$160.000

### \$152.000

### \$100.000

# **Franklin County**

### **Triangle North Executive - LHZ**

\$295,000

The money can be invested in runways, taxiways, safety and sustainability projects, as well as terminal, airport-transit connections and roadway projects

# **Gaston County**

### Gastonia Municipal - AKH

### \$159,000

The money can be invested in runways, taxiways, safety and sustainability projects, as well as terminal, airport-transit connections and roadway projects

# Highway Construction in Gaston and Cleveland Counties

### \$100,000,000

\$5.904.034

\$4,760,000

\$2,882,673

\$1,356,405

Infrastructure for Rebuilding America (INFRA) grant: Widen a segment of I-85 from six to eight lanes, add auxiliary lanes for interchanges

### Safety Improvements

Culverts, paving, drainage, grading, and resurfacing of NC 279 FR East of SR 1471 (Hoke Dr) to SR 1456 (White Jenkins Rd)

### **Traffic Management**

Upgrade Gastonia signal system and city-wide signal system

### Highway Planning and Construction

I-85 from US 321 to NC 273

### **Highway Planning and Construction**

Mount Holly NC 273 (S Main St), from South of Catawba Dr to Highland St at Ranking Ave

# **Gaston County Continued**

### Safety Improvements

Geometric safety improvements to the interchange I-85/US 321

### Wetland Mitigation

Wetland mitigation at Mount Holly NC 273 (S Main St), from Tuckaseegee Rd at Beatty Dr to Highland St at A and E Dr

### **Highway Planning and Construction**

Construct ADA ramps for areas with populations less than 5K in Div 12

### **Highway Planning and Construction**

Culverts, paving, drainage, grading, resurfacing at NC 279 FR E of SR 1471 (Hoke Dr) to SR 1456 (White Jenkins Rd)

### **Pedestrian Improvements**

Facilities for Pedestrians/Bicycles in Gaston County - construct sidewalk NC 279 (New Hope Rd) from US 29/74 (Franklin Blvd) to Hunt Ave

### **Pedestrian Improvements**

Facilities for Pedestrians/Bicycles in Gaston County (Neal Hawkins Rd sidewalk improvements, construct sidewalk on South side of Neal Hawkins Rd from existing sidewalk at Martha Rivers Park to existing sidewalk at Village of Parkside, construct mid-block crossing South of Forbes Rd and construct a sidewalk on North side of Neal Hawkins Rd from the mid-block crosswalk to Hawk Ridge Dr)

### \$1,087,062

### \$713,641

### \$671,216

### \$619,025

### \$412,800

### \$369,600

# **Gaston County Continued**

### **Highway Planning and Construction**

Construct ADA ramps at various locations

### **Pedestrian Improvements**

Facilities for Pedestrians/Bicycles in Gaston County - construct sidewalk in Gastonia SR 2200 (Cox Rd) from I-85 to Court Dr

### **Pedestrian Improvements**

\$256,800

\$286,442

\$280,000

Facilities for Pedestrians/Bicycles in Gaston County - construct missing sidewalk NC 279 (S New Hope Rd) from SR 2200 (Armstrong Park Rd) to SR 1255 (E Hudson Blvd)

### **Pedestrian Improvements**

\$246.400

Facilities for Pedestrians/Bicycles in Gaston County - construct sidewalk on one side of SR 1255 (Hudson Blvd) from SR 2200 (Gaston Day School Rd) to SR 2466 (Redbud Dr), SR 2466 (Redbud Dr) from SR 1255 (Hudson Blvd) to NC 279 (S New Hope Rd)

### Highway Planning and Construction

\$158,570

\$100,000

Gastonia - NC 279 (New Hope Rd) Burtonwood Drive to SR 2466 (Garrison Blvd)

### Bridge Replacement

Replace Bridge #79 in Gaston County over tributary of Muddy Fork Creek on SR 1421

# **Granville County**

### **Falls Lake**

Installation of fabricated service and emergency gates and replace and upgrade

### Henderson-Oxford - HNZ

The money can be invested in runways, taxiways, safety and sustainability projects, as well as terminal, airport-transit connections and roadway projects

### Safety Improvements

Railway-highway grade closure at Church St and Norfolk S Crossing #734896G

### **Highway Planning and Construction**

Structure, paving, grading, drainage by contract of Bridge #770096 over the Tar River on SR 1139

# **Greene County**

### **Rehab and Restoration**

Pavement rehabilitation on US 264 (Future I-587) in Greene County from the Pitt County line to the Wilson County line

### \$2,250,000

### \$159,000

### \$159,612

### \$137,920

### \$338,175

# **Guilford County**

### Piedmont Triad International – GSO

\$5.117.453

\$12,078,298

The money can be invested in runways, taxiways, safety and sustainability projects, as well as terminal, airport-transit connections and roadway projects

### Highway Planning and Construction

Drainage, grading, paving, structure, signals by contract at High Point US 311 and NC 68 (Eastchester Dr) interchange

### **Highway Planning and Construction**

Greensboro combined with R-2413C

### **Highway Planning and Construction**

Greensboro-Western loop from S of SR 2137 (Old Oak Ridge Rd) to North of US 220 (Battleground Ave)

### Highway Planning and Construction

Intersection and sidewalk improvements in Greensboro - US 220 (Battleground Ave) intersection with Westridge Rd

### University Transportation Center: North Carolina A&T State University \$3,000,000

UTCs advance transportation expertise and technology in the varied disciplines that comprise the field of transportation through education, research, and technology transfer activities

### **Highway Planning and Construction**

\$2.414.188

High-Point SR 1820 (Skeet Club Rd) from East of SR 1818 (Johnson St) to West of NC 68 (Eastchester Dr)

# **Guilford County Continued**

### **Highway Planning and Construction**

Greensboro - Western loop North of SR 2176 (Bryan Blvd) to US 20 (Battleground Ave)

### **Highway Planning and Construction**

Proposed US 311 BYP in Greensboro SR 4121

### **Highway Planning and Construction**

Greensboro - Downtown greenway-phase 2

### **Highway Planning and Construction**

Proposed US 311 BYP East SR 1332 (North Scientific St)

### **Highway Planning and Construction**

Interchange improvement: I-40/I-85, SR 1107 (Mebane-Oaks Rd) in Mebane

### **Highway Planning and Construction**

Grading, drainage, paving, structure, and signals by contract at Mebane - NC 119 relocation from North of US 70 to South of SR 1918 (Mrs. White Rd)

### **Highway Planning and Construction**

Intersection and sidewalk improvements in Greensboro - US 220 (Battleground Ave) intersection with Westridge Rd

### **Highway Planning and Construction**

Interchange improvements at I-40/US 421, intersection of SR 1850 (Sandy Ridge Rd) interchange in Greensboro

# \$11,206,263

\$7,269,873

\$5,545,578

### \$2,023,380

### \$1,927,664

### \$1,857,382

### \$1,832,171

### \$1,590,425

### \$1,542,033

### \$1,530,428

### \$918,400

# **Guilford County Continued**

### Highway Planning and Construction

I-85 .2 mile North of SR 3039 (Nelson Farm Rd) to 1.3 mile North of SR 3029 (Youngs Mill Rd) in Greensboro

\$877,755

\$755.504

\$723.641

\$450.000

### Highway Planning and Construction\$794,708

US 220 from SR 2182 to 0.2 mile N SR 2313 in Greensboro, PE

# Greensboro Urban Area MPO Safe Streets and Roads for All Application

The award will be used by the City of Greensboro to develop a comprehensive safety action plan

### **Highway Planning and Construction**

Computerized system in High Point

### Highway Planning and Construction\$612,237

SR 1008 (West Market St) SR 2007 (Bunker Hill Dr) Colfax to NC 68

### Highway Planning and Construction\$472,843

Lydia Greenway Trail from the Jamestown Municipal Building to Guilford Tech Community College Jamestown campus/Ragdale HS complex

### Safety Improvements

Install active warning devices: Gibsonville – SR 2748 (Springwood Ave) at Norfolk Southern RR Crossing #72290L

# **Guilford County Continued**

### Highway Planning and Construction

High Point SR 1820 (Skeet Club Rd) from East of SR 1818 (Johnson St) to West of NC 68 (Eastchester Dr)

### Pedestrian Improvements

Greensboro sidewalk improvements at English St, Lees Chapel Rd, Pisgah Church Rd and W Friendly Ave

### **Highway Planning and Construction**

Minor widening in Greensboro, Guilford County: US 29/70/220 (O'Henry Blvd) from I-40/BUS 85 to S of Florida St in Greensboro, add Iane on I-40/BUS 85 EB ramp onto NB US 29/70/220, extend US 29/70/220 SB ramp onto SR 3762 (MLK Jr Dr)

### Highway Planning and Construction

Greensboro-Western loop, I-73 Greensboro Western Loop interchange at SR 4121 (High Point Rd)

### Wetland Mitigation

Wetland mitigation in Guilford County; Greensboro Western Loop from I-85 to Lawndale Dr

### Safety Improvements

Safety in Guilford County, Pisgah Church Rd at N Elm St in Greensboro

### **Highway Planning and Construction**

Multi-use path at Latham Park Greenway

### \$374,505

### \$352,552

### \$317,780

### \$315,854

### \$298,875

### \$148,000

### \$136,988

# **Guilford County Continued**

### Highway Planning and Construction

I-40/85 from I-85 BYP to SR 4121 (High Point Rd)

### Highway Planning and Construction

\$106,389

\$132,035

Construct sidewalks at SR 1546 (College Rd) and SR 2179 (New Garden Rd)

# Halifax County

### High-Speed Internet - Halifax and Warren Counties

This Rural Development investment will be used to deploy a fiber-to-the-premises network to connect 5,434 people, 100 businesses, 76 farms and 22 educational facilities to high-speed internet in Halifax and Warren Counties in North Carolina

### **Highway Planning and Construction**

\$2,248,724

\$1.580.000

\$159.000

\$17.467.025

Pavement rehabilitation on I-95 from NC 481 (mile marker 154) to NC 561 (mile marker 160)

### Halifax County Schools

Clean School Bus Program Rebate to replace old school buses with zero-emission buses

### Halifax-Northampton Regional - IXA

The money can be invested in runways, taxiways, safety and sustainability projects, as well as terminal, airport-transit connections and roadway projects

# Harnett County

### Harnett Regional Jetport - HRJ

The money can be invested in runways, taxiways, safety and sustainability projects, as well as terminal, airport-transit connections and roadway projects

### **Highway Planning and Construction**

Improve interchanges at I-95 FR US 421

### **Highway Planning and Construction**

Improve interchanges at I-95 at SR 1808 (Jonesboro Rd) mile marker 74.5

### **Highway Planning and Construction**

Grading, drainage, paving, signals, and culvert by contract at US 401 for NC 96 to SR 1103

### Construction

Replace three existing 60-ft guyed towers at Qnn-1700981-Rcag with three 60-ft new self support towers at Johnsonville, NC

### Safety Improvements

Construct roundabouts in Harnett County: SR 1006 (Old Stage Rd) at SR 2084 (Leslie Campbell Ave), SR 1006 at SR1516 (Sheriff Johnson Rd), and NC 27 at SR 1516

### **Pedestrian Improvements**

Facilities for Pedestrians/Bicycles - Hwy 210 West from Walgreens to Fish Dr and South along Park St from Hwy 210 to W Lillington St

### \$295,000

### \$7,700,851

### \$4,227,364

### \$1,230,085

### \$1,159,870

### \$593,818

### \$470,268

# Harnett County Continued

### Safety Improvements

Safety improvements in Harnett County; widen curves and install rumble stripes at SR 1117 (Nursery Rd) from NC 27 to SR 1120 (Overhills Rd), SR 1120 from NC 24/87 to SR 1117 (Nursery Rd), and SR 1121 (Ray Rd) from SR 1117 (Nursery Rd) to SR 1120 (Overhills Rd)

### Safety Improvements

\$219,045

\$424,889

Safety improvements on SR 1229 (McDouglas Rd) curve with Culvert located East of SR 12513

### Safety Improvements

NC 87 at SR 1115 (Buffalo Lake Rd)

\$125,899

# Haywood County

### **Rehab and Restoration**

Pavement rehabilitation on I-40 from mile marker 27 to mile marker 31.625

### **Rehab and Restoration**

Pavement rehabilitation I-40 from mile marker 7 to mile marker 15

### **Bridge Replacement**

Replace Bridge #870155 and Bridge #870158 over Richland Creek on US 23/74 Northbound Ln

### **Rehab and Restoration**

Pavement rehabilitation in Haywood County, I-40 at the Haywood County Line from the Tennessee state line to mile marker 7

### **Highway Planning and Construction**

I-40 from US 74 (MP 27) to the Buncombe County line

### Highway Planning and Construction

I-40 from the Tennessee state line to Exit 15

### \$5,270,957

### \$3,141,544

### \$1,026,836

### \$950,480

### \$802,365

### \$222,626

# **Henderson County**

### **Highway Planning and Construction**

\$47,276,726

Drainage, grading, paving, signal, and structures, I-26 FR US 25 BUS (Exit 44) to NC 280 (Exit 40)

### **Highway Planning and Construction**

Intersection improvements in Hendersonville, US 25/SR 1164 (Erkwood Dr) SR 1779 (Shepherd St)

### **Highway Planning and Construction**

\$1,078,454

\$1,518,060

Interchange on I-40 at SR 1228 (Liberty Rd), US 19-23/NC 151 to SR 1224 (Monte Vista Rd)

### **Pedestrian Improvements**

\$483,829

\$103,500

Facilities for Pedestrians/Bicycles in Hendersonville - construct multi-use path at Clear Creek Greenway from Berkeley Mills Park to Lakewood Rd

### Safety Improvements

Install pedestrian signals/crosswalks, ramps and short segment of sidewalk: US 64 at SR 1574 (Fruitland Rd), U 64 at SR 1006 (Howard Gap Rd), US 64 at SR 1519 (Thompson St)/SR 1751 (Freeman St), and US 64 at SR 12749 (Orr's Camp Rd)/SR 1634 (Carolina Ave)

# Hertford County

### **Tri-County - ASJ**

The money can be invested in runways, taxiways, safety and sustainability projects, as well as terminal, airport-transit connections and roadway projects

### Ahoskie Creek Watershed and Horse-Flat Swamp Watershed

These two projects will assist with restoring the original design of the watershed when it was installed; Several storms have caused areas of severe erosion, in some instances prohibiting maintenance access

### Wetland Mitigation

US 13/NC 11 from West of Modlin Rd to East of NC 11/SR 1213 (Old NC 11)

# Hoke County

### **Highway Planning and Construction**

Construct roundabout on US 15/501 at SR 1225 (Ashemont Rd)

### Safety Improvements

Construct center turn lane and install signals on US 401 BUS at SR 1406 (Rockfish Rd)

### \$110,000

### \$7,805,000

### \$242,640

\$2,113,861

### \$1,119,042

# **Hyde County**

### Hyde County - 7W6

\$110.000

The money can be invested in runways, taxiways, safety and sustainability projects, as well as terminal, airport-transit connections and roadway projects

### **Ocracoke Island - W95**

\$110.000

\$763.000

\$4.782.037

\$1.871.369

\$1.396.500

\$1,052,935

The money can be invested in runways, taxiways, safety and sustainability projects, as well as terminal, airport-transit connections and roadway projects

## Iredell County

### Statesville Regional - SVH

The money can be invested in runways, taxiways, safety and sustainability projects, as well as terminal, airport-transit connections and roadway projects

### **Highway Planning and Construction**

Interchange on I-40/I-77

### **Highway Planning and Construction**

Major widening in Iredell County, NC 150 from SR 1902 (Harvel Rd) in Catawba County to I-77

### **Highway Planning and Construction**

I-40 near MP 119 in Burke County/near MP 146 Iredell County

### **Highway Planning and Construction**

Turn lanes on intersection of NC 115 and Faith Rd/Campus Ln

# Iredell County Continued

### **Highway Planning and Construction**

I-77 from the Mecklenburg/Iredell County line to Exit 45

### **Pedestrian Improvements**

Sidewalk network: Mooresville-Kistler Farm-Briarcliff-Bellingham-White Oak

### **Highway Planning and Construction**

New rest area pair on new location at I-77

### **Highway Planning and Construction**

Major widening in Iredell County, NC 150 from SR 1902 (Harvel Rd) in Catawba County to I-77

### Bridge Replacement

Replace Bridge #189 in Iredell County, over S Yadkin River on SR 1892 (Jennings Rd)

### \$831,877

### \$641,000

### \$384.690

### \$334.757

### \$160.000

# Jackson County

### Jackson County - 24A

\$110,000

The money can be invested in runways, taxiways, safety and sustainability projects, as well as terminal, airport-transit connections and roadway projects

### Highway Planning and Construction\$3,134,110

NC 107 from SR 1002 (Roger Rd) to NC 281

### Safety Improvements

\$2,659,500

\$144.000

\$123,936

Install long-life pavement markings for various two-lane secondary and primary routes in Cherokee, Jackson, and Macon Counties

# Highway Planning and Construction\$1,608,967Upgrade roadway at NC 107 from NC 116 to US 23 BUS\$1,146,244Highway Planning and Construction<br/>NC 107 from SR 1002 (Roger Rd) to NC 281\$1,146,244Safety Improvements\$257,609

Install open graded friction course pavement on US 23/74 near SR 1538 (Wilson Dr) near Balsam

### Highway Planning and Construction

Install guardrail at SR 1157 (Cullowhee Mtn Rd) near Cullowhee

### Pedestrian Improvements

Construct sidewalks: SR 1432 (Skyland Dr) from SR 1429 (Chipper Curve Rd) to US 23 BUS

# **Johnston County**

### Johnston Regional - JNX

The money can be invested in runways, taxiways, safety and sustainability projects, as well as terminal, airport-transit connections and roadway projects

### **Highway Planning and Construction**

Draining, grading, paving, structure: US 70 West SR 2565 (Sadisco Rd) West of SR 1915 (Turnage Rd)

### **Highway Planning and Construction**

New route: extend roadway on new location in Clayton, Range Rd extend SR 1560 (Ranch Rd) to US 70 BUS

### Safety Improvements

Roundabout, SR 1525 (Cornwallis Rd) at SR 1526 (Shiloh Rd/Josephine Rd)

### Highway Planning and Construction

Utility relocation, I-40 at NC 42

### **Highway Planning and Construction**

Drainage, grading, paving, and structure at US 70 West SR 2565 (Sadisco Rd) West of SR 1915 (Turnage Rd)

### **Highway Planning and Construction**

I-95 FR .4 mile North of US 70 BYP to .2 mile North of NC 222

### **Bridge Replacement**

Replace Bridges #82 and #85 over Black Creek on I-95

### \$295,000

### \$45,695,720

### \$7,500,000

### \$2,205,000

### \$2,127,767

### \$1,913,581

### \$1,325,205

### \$1,245,600

# **Johnston County Continued**

### Safety Improvements

Construct 3 lane section with center turn lane: SR 1003 (Buffalo Rd) between SR 1716 (Lake Wendell Rd) and SR 2637 (Lake Wendell Rd)

\$1,132,729

\$736,158

\$680,180

\$400.000

\$253,570

\$208,018

### **Rehab and Restoration**

Pavement rehabilitation in Johnston County, I-40 from SR 1010 (Cleveland Rd) to West of SR 1211 (Morgan Rd)

### **Rehab and Restoration**

Upgrade interchange: I-95 at US 70 BUS

### Highway Planning and Construction

SR 1003 (Buffalo Rd) FR US 70 to SR 1934 (Old Beulah Rd)

### Safety Improvements

US 301 between US 70 in Selma and US 70 BUS (Market St) in Smithfield

### Bridge Replacement

Replace Bridge #1010216 over Little Buffalo Creek on SR 2143

# Safety Improvements\$174,810Install roundabout and high visibility crosswalks on US 301/NC 242 (Wall St)at NC 50/242 (Main St)

# **Jones County**

### **Bridge Replacement**

Replace Bridge #32 over Tuckahoe Swamp on SR 1142

# Lee County

### Raleigh Exec Jetport at Sanford-Lee County - TTA \$295,000

The money can be invested in runways, taxiways, safety and sustainability projects, as well as terminal, airport-transit connections and roadway projects

### Mina Charter School Of Lee County

Clean Zero-Emission School Bus Program Rebate to replace old school buses with zero-emission buses

### Safety Improvements

Install long life pavement markings, various secondary roads in Div 8 in Chatham and Lee Counties

### Highway Planning and Construction

Construct ADA ramps at various locations in Lee and Moore Counties

### \$325,575

### \$2,765,000

### \$690,263

### \$288,000

# **Lenoir County**

### Kinston Regional Jetport at Stallings Field - ISO

The money can be invested in runways, taxiways, safety and sustainability projects, as well as terminal, airport-transit connections and roadway projects

### **Bridge Replacement**

Replace Bridges #52 and #152 in Lenoir County over the Neuse overflow on SR 1389

### Hghway Planning and Construction

Kinston and Lagrange: construct ADA ramp upgrades and install curb ramps and retrofit existing ramps to comply with ADA standards

### Safety Improvements

\$139,500

\$295.000

\$8,166,167

\$200,000

Convert median openings to reduced conflict intersection: C 11 at SR 1716 (Harvey Rouse Rd), NC 11 at NC 118/SR 1091 (Grifton-Hugo Rd) and NC 11 at SR 1714 (Creek Rd)

# Lincoln County

### Lincolnton-Lincoln County Regional - IPJ

The money can be invested in runways, taxiways, safety and sustainability projects, as well as terminal, airport-transit connections and roadway projects

### Highway Planning and Construction

NC 16 BUS at SR 1394 (N Pilot Knob Rd) and SR 1393 (Hagers Ferry Rd) at SR 1394 (N Pilot Knob Rd)

# Macon County

### Macon County - 1A5

The money can be invested in runways, taxiways, safety and sustainability projects, as well as terminal, airport-transit connections and roadway projects

### Safety Improvements

Install long-life pavement markings for various two-lane secondary and primary routes in Cherokee, Jackson, and Macon Counties

### **Pedestrian Improvements**

Facilities for Pedestrians/Bicycles in Macon County/Franklin, SR 1729 (Depot St) from US 441 BUS (E Main St) to SR 1667 (Wayah St)

### **Bridge Replacement**

Bridge #11330022 over Little Tennessee River on US 441

### \$295,000

### \$128,975

### \$159,000

### \$2,659,500

### \$317,000

### \$110,570

# **Madison County**

### **Highway Planning and Construction** \$84,007,169

Add additional lanes to I-26 FR NC 146 (Long Shoals Rd) at Exit 37 to I-40

### **Highway Planning and Construction** \$25,356,300

Major widening to multi-lanes on I-26 at US64 (Exit 49) to US 25 BUS (Exit 44)

### **Rehab and Restoration**

\$6.900.000

\$3,672,621

\$1,729,059

\$1.087.200

I-26 from the Tennessee state line to mile marker 9; replace curb and drainage boxes/rehabilitate bridges

### **Highway Planning and Construction**

Major widening to multi-lanes on I-26 at US64 (Exit 49) to US 25 BUS (Exit 44)

Bridge Replacement \$2,140,000

Replace Bridge #560071 on SR 1395 over Big Laurel Creek

**Bridge Replacement** 

Replace Bridge #73 over Foster Creek on SR 1341

\$1,202,400 Safety Improvements

Install long-life pavement markings in Div 13, various secondary routes

### Safety Improvements

Install long-life pavement markings in Div 13, various secondary routes

Wetland Mitigation \$942.418 Upgrade interchange/mitigation: I-26 at the NC 191 (Brevard Rd) Interchange

# Madison County Continued

### **Highway Planning and Construction**

Major lane widening in Henderson County, on I-26 at US 64 (Exit 49) interchange

### Safety Improvements

US 25/70 at SR 1582 (Long Branch Rd) near Marshall

# Martin County

### Martin County - MCZ

The money can be invested in runways, taxiways, safety and sustainability projects, as well as terminal, airport-transit connections and roadway projects

### **Rehab and Restoration**

Pavement rehabilitation US 13/64 (future I-87) from US 64 ALT to NC 125

### Wetland Mitigation

Wetland mitigation: NC 125 from SR 1182 (E College Rd) to NC 125 Northwest of Williamston

### \$446.110

### \$160,649

### \$110,000

### \$2,886,047

### \$261,916

# **McDowell County**

### **Highway Planning and Construction**

\$490,158

Pavement Rehab - I-40 from W of Burke County line at Bridge #163 and #165 to mile marker 119

### **Pedestrian Improvements**

### \$185,000

Facilities for Pedestrians/Bicycles in McDowell County, construct greenway (T4-2) Phillips/Rabb

# Mecklenburg County

### Charlotte/Douglas International - CLT

The money can be invested in runways, taxiways, safety and sustainability projects, as well as terminal, airport-transit connections and roadway projects

### Charlotte/Douglas International Airport

### \$32.000.000

\$43.247.316

Funding will be used for the rehabilitation of Concourse E, including updates to hold rooms, restrooms, and circulation areas

### **Bridge Rehab and Restoration**

### \$7.041.221

\$6.140.969

Pavement and bridge rehabilitation on I-77 from I-277 to North of NC 27

### **Rehab and Restoration**

Bridge preservation and pavement rehabilitation in I-85 from .2 mile West of NC 16 (Brookshire Blvd) to I-77

# Mecklenburg County Continued

### **Highway Planning and Construction**

Grading, drainage, paving, structure, signals, and retaining walls by contract on I-77 and SR 2136 (Gilead Rd) interchange

### Safety Improvements

Proven Countermeasures to Implement Vision Zero

### **Highway Planning and Construction**

I-485 (Charlotte outer loop)/I-85

### **Highway Planning and Construction**

New construction on I-77 from I-277 (Brookshire Fwy) to West Catawba Avenue (Exit 28)

### **Highway Planning and Construction**

New route in Mecklenburg County, N University Research Park I-85 overpass from SR 2722 (Louis Rose PI) to Doug Mayes PI

### **Highway Planning and Construction**

Bridge rehab, drainage, grading, and paving on I-277 (Brookshire Fwy), I-77 to E 10th St

### Safety Improvements

Install superstreet in Mecklenburg at NC 16 (Brookshire Blvd) at both SR 2006 (Old Plank Rd) and SR 2008 (Pleasant Grove Rd)

### \$4.644.705

### \$4,466,688

### \$4,215,309

### \$4.174.281

### \$4.135.000

### \$2,200,000

### \$1,845,000

# **Mecklenburg County Continued**

### **Highway Planning and Construction**

Pavement rehab on I-85 from the Gaston County line to .7 miles North of the Gaston County line

\$1,783,932

\$1,760,000

\$1.025.566

\$1.000.000

### Highway Planning and Construction

Grading, drainage, paving, structure, signals, and retaining walls by contract on I-77 and SR 2136 (Gilead Rd) interchange

# Highway Planning and Construction\$1,629,696FY 23 planning supplement, statewide#1,444,033Highway Planning and Construction\$1,444,033I-77 at Hambright Rd interchange#1,291,698

I-485 (Charlotte outer loop) East of NC 115 to I-85 North

# Highway Planning and Construction\$1,195,829

Charlotte-US 74 (Independence Blvd) from the Charlotte outer loop to Idlewild Rd

### Highway Planning and Construction

Construct McDowell Creek Greenway, Magnolia Plaza to Westmoreland Rd in Cornelius

### **Reconnecting the West End**

Funds will be used to study the existing interchanges of I-77 both at West 5th St and at West Trade St to address barriers to access

# **Mecklenburg County Continued**

### Highway Planning and Construction

I-77 at Lakeview Rd interchange

### **Highway Planning and Construction**

I-485 from I-77 to US 74 Independence Blvd

### Highway Planning and Construction

Construct roadway on new location in Mecklenburg County, SR 2415 (Bailey Rd) from Poole Place Dr to US 21 (Statesville Rd)

### **Bridge Replacement**

Replace Bridge #250066/#250069 over southern RR on US 29

### **Rehab and Restoration**

Milling, pavement markings, pavement rehabilitation, and paving on I-485 from mile marker 43 to mile marker 49

### **Rehab and Restoration**

Pavement rehab in Mecklenburg County: I-85 from South of SR 1601 (Moores Chapel Rd) at mile marker 28.3 to .1 mile North of SR 5901

### **Highway Planning and Construction**

S3128 (Lawyers Rd) FR SR1004 (Bain School Rd) to SR1524 (Stevens Mill Rd) in Mint Hill

### **Highway Planning and Construction**

SR 1009 (John St/Old Monroe Rod) SR 3448/3474 (Trade St) SR 1377 (Wesley Chapel-Stouts Rd) in towns of Matthews and Stallings

### \$877,101

### \$791,580

### \$756,000

### \$620,000

### \$517,507

### \$495,612

### \$424,218

### \$239,990

# **Mecklenburg County Continued**

### **Pedestrian Improvements**

Facilities for Pedestrians/Bicycles, construct Greenway on Sam Newell Rd multi-use path - SR 3168 (Sam Newell Rd) from Rice Rd to Crown Point Elementary School in Matthews

### Highway Planning and Construction

Charlotte SR 2467 (Mallard Creek Rd) SR 2480 (Sugar Creek Rd) and SR 2665 (Harris Blvd)

### **Rehab and Restoration**

Pavement preservation in Mecklenburg County: pavement preservation, structure preservation, and pavement markers and markings on I-85 from the concrete pavement joint at the US 29/NC 49 connector to the concrete pavement joint North of NC 73

### **Rehab and Restoration**

Pavement rehab on I-277/US 74 FR I-77 to Brevard St

### **Bridge Replacement**

Replace Bridge #590433 over McAlpine Creek on Sardis Ln

# **Mitchell County**

### Safety Improvements

Install long life pavement markings in Div 13 - various secondary routes in Burke, Mitchell, Rutherford, and Yancey Counties

### Wildfire Prevention

Community Wildfire Defense Grant program which helps communities plan for and mitigate wildfire risks as the nation faces an ongoing wildfire crisis

### Safety Improvements

Upgrade guardrails in Mitchell County, NC 226 from US 19 East to SR 1250 (Snow Creek Rd)

# **Montgomery County**

### Montgomery County - 43A

The money can be invested in runways, taxiways, safety and sustainability projects, as well as terminal, airport-transit connections and roadway projects

### \$238,000

\$192,000

\$189.592

\$176,000

\$100,000

### \$1,440,000

### \$118,935

### \$112,500

### \$110,000

# **Moore County**

### Moore County - SOP

The money can be invested in runways, taxiways, safety and sustainability projects, as well as terminal, airport-transit connections and roadway projects

### Safety Improvements

Roundabout: NC 2 (Midland Rd) at US 1 and NC 2 (Midland Rd) at NC 22 (Central Dr)

### Highway Planning and Construction

Construct ADA ramps at various locations in Lee and Moore Counties

### Highway Planning and Construction

US 1 (Sandhills Blvd) FR Old US 1 to SR 1112 (Roseland Rd) in Aberdeen

### Safety Improvements

Roundabout: NC 2 (Midland Rd) at US 1 and NC 2 (Midland Rd) at NC 22 (Central Dr)

# **Nash County**

### Rocky Mount-Wilson Regional – RWI

The money can be invested in runways, taxiways, safety and sustainability projects, as well as terminal, airport-transit connections and roadway projects

### Bridge Replacement

Replace Bridge #203 over I-95 on SR 1522

### **Highway Planning and Construction**

Rocky Mount-US 301 BYP from NC 43-48 (Benvenue Rd) to SR 1836 (May Dr)

### Safety Improvements

Rocky Mount - US 301 BYP from NC 43-48 (Benvenue Rd) to SR 1836 (May Dr)

### Safety Improvements

Install thermoplastic pavement markings and snow plowable markers on NC 97 from NC 231 to NC 58  $\,$ 

### **Highway Planning and Construction**

Federal enhancement to perform landscape improvements on US 264 in Nash County

# \$891,344

\$295,000

\$302,400

502,400

\$400,000

\$135,000

### \$295,000

### \$1,827,924

### \$655,850

### \$326,545

### \$121,582

### \$106,695

# **New Hanover County**

### Wilmington International - ILM

\$3,781,091

The money can be invested in runways, taxiways, safety and sustainability projects, as well as terminal, airport-transit connections and roadway projects

### Port of Wilmington

New intermodal facility for loading and discharging containers at the port

### **Carolina Beach**

Area South Portion Periodic Renourishment and Carolina Beach Portion Periodic Renourishment

### Wilmington Harbor

Dredging, surveys, and update dredged material management plan

### **Cape Fear River**

Plans and specifications for Esplanade at William O'Huske Land (Damage Repair) and rehab of Lock Chambers

### Silver Lake Harbor

Dredging, surveys, and turbidity monitoring

### Carolina Beach Inlet

Dredging and surveys

# **Highway Planning and Construction**

US 74 (MLK Jr Pkwy) FR US 117/NC 132 (College Rd)

# **New Hanover County Continued**

### Safety Improvements

Median mods and pedestrian improvements: intersection of US 17 BUS (3rd St) and Dock St in Wilmington

### Safety Improvements

US 74/76 Wrightsville Beach Drawbridge (Bridge #12) Crossing Intercoastal Waterway

### **Highway Planning and Construction**

Facilities for Pedestrians/Bicycles: Construct bike lanes along St Joseph Ave and Lewis Dr from Lake Park Blvd to Access Dr

### **Highway Planning and Construction**

Intersection at US 74 (Eastwood Rd) and SR 1409 (Military Cutoff Rd)

### Masonboro Inlet and Connecting Channels \$250,000

Jetty inspection and maintenance

### **Highway Planning and Construction**

SR 1175 (Kerr Ave) interchange at SR 2649 (MLK Jr Pkwy)

### **Pedestrian Safety Improvements**

Construct signalized pedestrian crossing: Wilmington - S 17 BUS (Market St) and 21st St

### \$16,884,000

\$18,054,000

\$10,250,000

\$6,500,000

\$4,370,000

\$1.040.000

\$726,080

### \$668.452

### \$354,037

### \$328,451

### \$290.800

### \$242,400

### \$131.422

# Northampton County

### **Bridge Rehab and Restoration**

\$950,717

Bridge rehab and install strip seal bridge joints on I-95 between Chockoyotte Creek (mile marker 172) and the Virginia state line (mile marker 182)

# **Onslow County**

### Albert J Ellis - OAJ

### \$1,737,407

\$6,224,316

\$4,754,095

The money can be invested in runways, taxiways, safety and sustainability projects, as well as terminal, airport-transit connections and roadway projects

### **Highwy Planning and Construction**

Add paved shoulders and improve intersections on SR 1308 (Gum Branch Rd) SR 1388 (Timothy Rd) to the City Limits of Richlands

### Safety Improvements

Convert 2 lane to 3 lane with 2-way left turn lane on NC 172 FR Camp Lejeune Gate to NC 210

### **New River Inlet**

Dredging and surveys

### **Highway Planning and Construction**

Convert 2 lane to 3 lane with 2-way left turn lane on NC 172 FR Camp Lejeune Gate to NC 210

# **Onslow County Continued**

### Highway Planning and Construction

Convert 2 lane to 3 lane with 2-way left turn lane on NC 172 FR Camp Lejeune Gate to NC 210

### **Highway Planning and Construction**

NC 53 (Western Blvd) at SR 1336 (Henderson Dr)

### Safety Improvements

NC 24 (Lejeune Blvd) at the intersection of SR 1829 (Hunters Trail) and Butler  $\mbox{Dr}$ 

### **Highay Planning and Construction**

US 17 (New Bern Hwy) and SR 1407 (Wolf Swamp Rd) and SR 1326 (Drummer Kellum Rd)

\$3,000,000

\$1,865,566

# \$612,000

### \$515,700

### \$382,177

### \$112,655

# **Orange County**

### **Highway Planning and Construction**

Widen to 6 lanes and install ITS on I-40/I-85 to the Durham County line

### **Pedestrian Improvements**

\$1,036,000

\$14,283,729

Construct sidewalks, bike lane, multi-use paths: Homestead Rd from Seawell School Rd to Weaver Dairy Rd Exit

### **Rehab and Restoration**

\$972,000

\$105,700

\$101,044

Pavement rehab on I-85/US 15 From N of SR 1637 (Redwood Rd) in Durham County to South of US 15/SR 1100 (Gate One Rd) in Granville County

### **Highway Planning and Construction**

Superelevation in horizontal curve by wedging on SR 1710 (Old NC 10) approximately 1400' West of SR 1561/1709 (Lawrence Rd) East of Hillsborough

### Safety Improvements

Safety in Orange County: SR 2049 (South Rd) at Raleigh St, SR 2048 (South Rd) at Country Club Rd/SR 1902 (Manning Dr) at Paul Hardin Dr, SR 1902 (Manning Dr) at Ridge Rd/Skipped Bowles Dr

# **Pamlico County**

### Safety Improvements

Install long-life pavement markings on US between Nunn St in Havelock and SR 1605 (Friendly Rd) in Morehead City, 55 between US 17 in Bridgeton and SR 1210 (1st St) in Bayboro

### **Bridge Replacement**

Replace Bridge #1370057 over Dawson Creek on SR 1302

# **Pasquotank County**

### Elizabeth City CG Air Station/Regional - ECG

The money can be invested in runways, taxiways, safety and sustainability projects, as well as terminal, airport-transit connections and roadway projects

### Safety Improvements

Signal system and traffic signal system in Elizabeth City

### Weeksville Road Accessibility and Connectivity Plan \$2,000,000

Elizabeth City will receive \$2 million to fund the engineering and design of an approximately 3.6 miles multi-use path on Weeksville Rd (NC 344) and add sidewalks/paths on key local connectors to the NC 344 corridor

### Bridge Replacement

Replace Bridge #34 over Knobbs Creek tributary in Elizabeth City

### \$499.049

### \$120,000

### \$159.000

### \$2,356,896

### \$1,651,980

# **Pasquotank County Continued**

### **Rehab and Restoration**

Pavement rehab on US 17 (future I-87) in Pasquotank County from the Perquimans County line to the North end of US 17 BYP

### **Highway Planning and Construction**

\$200,000

\$312,492

Minor widening/no added capacity, modernize the roadway on US 158 from SR 1002 (Acorn Hill Rd) to the Pasquotank County line

## Pender County

New Topsail Inlet and Connecting Channels\$520,000

Dredging, surveys, and turbidity monitoring

# **Person County**

### Raleigh Regional at Person County - TDF

\$159,000

\$382,835

The money can be invested in runways, taxiways, safety and sustainability projects, as well as terminal, airport-transit connections and roadway projects

### **Highway Planning and Construction**

US 501/NC 49 Roxboro to SR 1521

# **Pitt County**

### Pitt-Greenville - PGV

The money can be invested in runways, taxiways, safety and sustainability projects, as well as terminal, airport-transit connections and roadway projects

### **Highway Planning and Construction**

Construct improved two-lane road by widening lanes and shoulder, improving curvature, and installing curb and gutter mods on SR 1142 (Prison Camp Rd) from NC 903 to SR 1182 (E College Rd)

### **Highway Planning and Construction**

SR 1958 (Dickinson Blvd) from NC 11 to SR 1610 (Reade Circle)

### **Highway Planning and Construction**

SR 1958 (Dickinson Blvd) from NC 11 to SR 1610 (Reade Circle)

### **Highway Planning and Construction**

Widen roadway to multi-lanes in Greenville, SR 1700 (Evans St and Old Tar Rd) FR SR 1711 (Worthington Rd) in Winterville to US 264A (Greenville Blvd)

### **Highway Planning and Construction**

Greenville-South Tar River Greenway-Phase 3

### **Rehab and Restoration**

Pavement rehabilitation on US 264/258 (future I-587) in Pitt County from the Greene County line to SR 1467 (Stanstonburg Rd) interchange (Greenville SW BYP)

### \$1,035,200

### \$17,436,126

### \$7,318,972

### \$6,000,000

### \$4,000,000

### \$991,191

### \$923,753

# **Pitt County Continued**

### **Bridge Replacement**

Replace Bridge #1470096 on Rock Spring Rd over Greens Mill Run in Pitt County

### Highway Planning and Construction

Widen roadway to multi-lanes in Greenville, SR 1700 (Evans St and Old Tar Rd) FR SR 1711 (Worthington Rd) in Winterville to US 264A (Greenville Blvd)

### Bridge Replacement

\$300,000

\$184,500

\$160,000

\$400.000

\$390,000

Replace Bridge #1470719 on Oxford Rd over Meeting House Branch

# Highway Planning and Construction\$298,811

Crossover revisions on NC 11 at SR 1131 (Reedy Branch Rd)

### Highway Planning and Construction

Construct roundabout on SR 1711 (Worthington Rd) at SR 1709 (Corey Rd)

### Highway Planning and Construction

Construct ADA-compliant curb ramps at 4 municipalities in Pitt County

# Randolph County

### Asheboro Regional - HBI

The money can be invested in runways, taxiways, safety and sustainability projects, as well as terminal, airport-transit connections and roadway projects

### **Highway Planning and Construction**

Minor widening, reconstruct and modify interchange on: US 64 from Asheboro BYP to East of I-73, I-74, and US 220, reconstruct interchange at NC 49, replace Bridge #750171 over US 64 and NC 49

### **Rehab and Restoration**

Pavement rehab on I-85 from NC 109 in Thomasville to SR 1009 (S Main St) in Archdale

### Highway Planning and Construction

US 311 North of SR 1929 (Spencer Rd) to US 220/Future I-73

### Highway Planning and Construction

Greensboro - Western loop from US 220 (Battleground Ave) SR 2303 (Lawndale Dr)

### **Highway Planning and Construction**

Construct ADA ramps at various locations in Chatham and Randolph Counties

### \$159,000

### \$11,068,823

### \$8,977,052

### \$1,047,654

### \$331,292

### \$126,400

# **Richmond County**

### **Richmond County - RCZ**

\$159.000

The money can be invested in runways, taxiways, safety and sustainability projects, as well as terminal, airport-transit connections and roadway projects

### **Rehab and Restoration**

Drainage, paving, and grading on I-73/I-74 from SS 1455 (Fire Tower Rd) to the Montgomery County line

### **Highway Planning and Construction**

US 220 BYP - I-73/74 Corridor

### **Highway Planning and Construction**

US 220 BYP 0.3 miles South SR 1140 (Old Charlotte Hwy) 0.2 miles Southwest of SR 1304 (Harrington Rd)

### Highway Planning and Construction

Future I-73 Corridor on US1 from 2 Km North of SR 1606 (Fox Rd) South of SR 1001 (Marston Rd)

### **Highway Planning and Construction** \$175,200

US 220 BYP FR US 74 BYP West of Rockingham at SR 1109 (Zion Church Rd) interchange to South of SR 1140 (Old Charlotte Hwy)

### Wildfire Prevention

Community Wildfire Defense Grant program which helps communities plan for and mitigate wildfire risks as the nation faces an ongoing wildfire crisis

# **Richmond County Continued**

### **Highway Planning and Construction**

US 220 BYP from South SR 1140 (Old Charlotte Hwy) to Southwest of SR 1304 (Harrington Rd)

# **Robeson County**

### Lumberton Regional - LBT

The money can be invested in runways, taxiways, safety and sustainability projects, as well as terminal, airport-transit connections and roadway projects

### **Rehab and Restoration**

Pavement rehab and interchange improvements on I-95 from mile marker 13 to mile marker 2, combined with I-5879: I-95 at SR 1536 (Carthage Rd) Exit 19

### **Rehab and Restoration**

Pavement rehab on I-95 from SC state line to SR 115 (E Dew Rd)

### Meadow Branch Channel Watershed

Resiliency: The project will help restore crucial draining by replacing failing culverts, clearing and repairing ditch banks, restoring travel ways, and removing sediment; the project falls within the boundaries of the Lumbee Tribe

### Moss Neck Channel Watershed

Resiliency: The project will help restore crucial draining by replacing failing culverts, clearing and repairing ditch banks, restoring travel ways, and removing sediment; the project falls within the boundaries of the Lumbee Tribe

### 126

\$5,000,000

\$1,152,000

\$658,587

\$266,620

\$155,160

### \$131.638

### \$159.000

### \$13.111.300

### \$11.655.920

### \$7,805,000

### \$7,805,000

# **Robeson County Continued**

### **Back and Jacob Swamp Watersheds**

Resiliency: The project will help restore crucial draining by replacing failing culverts, clearing and repairing ditch banks, restoring travel ways, and removing sediment; the project falls within the boundaries of the Lumbee Tribe

### **Bridge Replacement**

Replace Bridge #108 over Indian Swamp on SR 2269

### **Highway Planning and Construction**

New route in Fayetteville, outer loop from S of SR 1118 (Parkton Rd) to South of SR 1003 (Camden Rd) combined with U-2519AA outer loop I-95 to South of SR 1118 Robeson County

### **Rehab and Restoration**

Pavement rehab on I-74 from NC 710 to NC 41

### **Highway Planning and Construction**

I-95 from the South Carolina State Line (MP 0) to .400 miles South of NC 711 (MP 16)

### Safety Improvements

Install left turn lanes on NC 211 at SR 1529 (Mount Olive Church Rd)

### Safety Improvements

Construct roundabout at NC 710, at SR 1339 (Deep Branch Rd) approximately 1.2 miles West of Pembroke

# **Robeson County Continued**

### Safety Improvements

Install rumble stripes on SR 1339 (Deep Branch Rd/Preston Rd) from NC 711 to SR 1338

### **Pedestrian Improvements**

Construct signalized pedestrian crossing: Lumberton - NC 41 (MLK Jr Dr) at NC 72 (W Second St)/SR 1599 (MLK Jr Dr)

### Safety Improvements

Construct unsignalized crosswalk with pedestrian refuge and sidewalk on SR 1984 (Linkhaw Rd) approximately 600 feet East of SR 1997 (Fayetteville Rd) in Lumberton

### Safety Improvements

Facilities for Pedestrians/Bicycles: Construct signalized pedestrian crossing in Lumberton - NC 41 (MLK Jr Dr) at NC 72 (W Second St)/SR 1599 (MLK Jr Dr)

### **Rehab and Restoration**

Highway Planning and Construction: rehabilitation and restoration on I-74 from 0.4 mile East of US 74 alt to US 74

\$2.855.997

\$2,075,342

\$904.766

\$593.369

\$526.869

\$315,000

### \$7,805,000

### \$300.609

### \$180,000

### \$151,077

### \$104.797

### \$102,477

# **Rockingham County**

### **Rockingham County NC Shiloh - SIF**

\$159,000

\$320,510

\$320,000

\$200,000

\$127,529

\$100,000

The money can be invested in runways, taxiways, safety and sustainability projects, as well as terminal, airport-transit connections and roadway projects

### Highway Planning and Construction

Guardrail end unit upgrades for multiple in Div 7

### Bridge Replacement

Replace Bridge #00000001570140 over Dan River in Madison County on SR 1138 (Lindsey Bridge Rd)

### Bridge Replacement

Replace Bridge #00000001570124 over the Mayo River in Madison on SR 2177 (Dan Valley Rd)

### **Bridge Replacement**

Replace bridge over Wolf Island Creek on SR 1929

### Dan River Regional Water Supply Project

Dan River Regional Water Supply Project letter report and agreement execution

# **Rowan County**

### Mid-Carolina Regional - RUQ

The money can be invested in runways, taxiways, safety and sustainability projects, as well as terminal, airport-transit connections and roadway projects

### Rehab and Restoration

Pavement rehab and bridge preservation on I-85 from 1.3 miles North of SR 2539 (Peach Orchard Rd) to .8 miles North of SR2528 (Julian Rd) in Salisbury

### **Highway Planning and Construction**

I-85 from North of SR 2120 (Long Ferry Rd, Exit 81) Rowan County-North of NC 150 Davidson County

### **Bridge Replacement**

Replace Bridge #00000001590066 over the Norfolk/Southern Roadway TRX on SR 1724 (Hurley School Rd)

### **Highway Planning and Construction**

I-85 from Lane St (Exit 63) in Cabarrus County to US 29-601 connector (Exit 68) in Rowan County

### **Highway Planning and Construction**

SR 1221 (Old Beatty Ford Rd) SR 2335 (Lower Stone Church Rd) SR 1337 (Lentz Rd)

### \$295,000

### \$7,780,656

### \$7,465,000

### \$1,916,243

### \$909,072

### \$888,513

# **Rowan County Continued**

### **Highway Planning and Construction**

\$423,126

Road widening, intersection realignment, turn lanes, and geometric improvements on NC 801/SR 2048 (Cool Springs Rd/Woodleaf Rd) SR 1951 (Parks Rd) SR 2048 (Woodleaf Rd) NC 801/SR 2004 (Woodlear Barber Rd/ Quarry

### Highway Planning and Construction

\$243,200

\$207,000

I-85 FR NC 73 in Cabarrus County (Exit 55) to Lane St (Exit 63)

### **Rehab and Restoration**

Highway Planning and Construction: pavement rehab and bridge preservation on I-85 from 1.3 miles N of SR 2539 (Peach Orchard Rd) to .8 miles North of SR 2528 (Julian Rd) in Salisbury

### Safety Improvements

Install roundabout in Cabarrus County on SR 1002 (Old Salisbury Concord/ Old Concord Rd) at SR 2400 (Irish Potato Rd) near Kannapolis

### **Pedestrian Improvements**

### \$120,720

\$184,500

Construct sidewalk connections to Salisbury Greenway/Carolina Thread Trail on US 601 (Jake Alexander Blvd) from North of Kelsey Scott Park Greenway to end of Salisbury Mall

# **Rutherford County**

### **Rutherford County-Marchman Field - FQD**

The money can be invested in runways, taxiways, safety and sustainability projects, as well as terminal, airport-transit connections and roadway projects

# Partnership for Active Regional Transportation and Neighborhood Equity

PARTNERS will deploy a combination of infrastructure improvements and innovative technologies to address transportation challenges in Rutherfordton and Spindale

### Safety Improvements

Install long life pavement markings on various secondary routes in Div 13

### **Bridge Replacement**

Replace Bridge #145 over Floyd's Creek on SR 2125 (Harris Henrietta Rd)

### Safety Improvements

Upgrade guardrails Div 13 - US 321, US 70, US 19 E, and US 221 Alt

### \$295,000

### \$20,040,000

### \$941,400

### \$160,000

### \$135,000

# Sampson County

### **Clinton-Sampson County - CTZ**

\$159.000

\$3,230,629

\$1,476,828

\$440.000

\$418.000

\$200,000

The money can be invested in runways, taxiways, safety and sustainability projects, as well as terminal, airport-transit connections and roadway projects

### Safety Improvements

Install long-life pavement markings on various secondary routes in Sampson and Duplin Counties

### Bridge Replacement

Replace Bridge #248 over six runs creek on SR 1904 (Pine Ridge Rd)

### Bridge Replacement

Replace Bridge #1630169 over Jernigan's Mill Race on SR 1620 (Timothy Rd)

### **Bridge Replacement**

Replace Bridge #187 over Back Swamp on SR 1828 (Cypress Creek Rd)

### Bridge Replacement

Replace Bridge #188 over Ward Swamp on SR 1817 (Bradshaw Rd)

### Bridge Replacement \$120,000 Replace Bridge #72 over Great Coharie Creek on SR 1206 (Wright Bridge Rd)

# **Scotland County**

### Laurinburg-Maxton - MEB

The money can be invested in runways, taxiways, safety and sustainability projects, as well as terminal, airport-transit connections and roadway projects

# **Stanly County**

### Stanly County - VUJ

The money can be invested in runways, taxiways, safety and sustainability projects, as well as terminal, airport-transit connections and roadway projects

### Safety Improvements

Intersection improvements on US 52 from Norwood City Limits Northward to NC 138

### Safety Improvements

Construct roundabout at SR 1542 (Ridge St) and SR 1524 (Carter Acre Rd) near Albemarle

### Bridge Replacement

Replace Bridge #102 over Long Creek on SR 1917 (Bethlehem Church Rd)

### Safety Improvements

Construct left turn lane on SR 1650 (NE connector) and SR 1538 (Moss Springs Rd) northernmost intersection

### \$110.000

### \$159.000

### \$1,139,147

### \$655.992

### \$356.000

### \$200.096

# **Stokes County**

### **Highway Planning and Construction**

\$47,268,407

\$2,449,979

\$1,860,954

\$1.216.864

Grading, drainage, paving, ITS, structures by contract in Winston-Salem on Northern Beltway (eastern section) from US 311 to SR 2211 (Baux Mtn Rd)

### Wetland Mitigation

Initial mitigation charges for permits in FY18, Winston-Salem Northern Beltway western section from I-40 to US 52 and eastern section from US 311 to US 52

### **Highway Planning and Construction**

Grading drainage, paving, and ITS structures by contract on the eastern section of the Northern Beltway in Winston-Salem, Forsyth County from US 311 to SR 2211

### **Highway Planning and Construction**

Construct ADA compliant curb ramps at various locations

# Surry County

### Elkin Municipal - ZEF

The money can be invested in runways, taxiways, safety and sustainability projects, as well as terminal, airport-transit connections and roadway projects

### Mount Airy/Surry County - MWK

The money can be invested in runways, taxiways, safety and sustainability projects, as well as terminal, airport-transit connections and roadway projects

### **Rehab and Restoration**

Pavement rehab on I-74 from I-77 to US 601

### **Rehab and Restoration**

Pavement rehab on I-77 in Surry and Yadkin Counties from US 21 in Yadkin (Exit 79) to mile marker 83.4 in Surry

### **Rehab and Restoration**

Rehabilitation on I-74 from .3 mile East of SR 2258 (old 601) to .6 miles East of US 52

Bridge Replacement

Replace Bridge #1710122 over Toms Creek on US 52 Northbound Ln

### **Highway Planning and Construction**

I-74 from I-77 to US 601

### **Highway Planning and Construction**

Upgrade guardrail end units at various locations in Surry County

### \$159.000

### \$159,000

### \$4,434,400

### \$910,702

### \$698,543

### \$537,600

### \$441,384

### \$432.247

# Transylvania County

### **Highway Planning and Construction**

Widen to multi-lanes: NC 191 FR SR 1381 (Mountain Rd) to NC 280

### Highway Planning and Construction

\$247,200

Construct ADA curb and ramp upgrades for areas with populations less than 5K

### Highway Planning and Construction

\$188,000

\$176.000

\$128,000

\$110.000.000

\$790.409

Construct ADA curb and ramp upgrades for areas with populations greater than 5K, but less than 200K

### Pedestrian Improvements

Construct bike/pedestrian bridge from City of Brevard existing shared-use path across Davidson River

### **Pedestrian Improvements**

Construct bike/pedestrian bridge from City of Brevard existing shared-use path across Davidson River

# **Tyrrell County**

### Alligator River Bridge

This award will support the construction of a modern high-rise fixed-span bridge that will improve travel times and safety, for cars, bikes, and pedestrians, along a primary East-West route in Northeastern North Carolina between I-95 and the Outer Banks

# **Union County**

### **Charlotte-Monroe Executive - EQY**

The money can be invested in runways, taxiways, safety and sustainability projects, as well as terminal, airport-transit connections and roadway projects

### **Highway Planning and Construction**

Widen to multi-lane facility in Indian Tail - SR 1009 (Old Monroe Rd) from West of Morningside Meadow Ln to East of SR 1377 (Wesley Chapel Stouts Rd)

### Safety Improvements

Railway-highway crossing closure at SR 1432 (Tory Path Rd) and CSX transportation crossing #638898H near Waxhaw

### **Pedestrian Improvements**

Facilities for Pedestrians/Bicycles on Union County Indian Trail in Unionville (Indian Trail Rd and Sardis Rd)

### Safety Improvements

Install roundabout on NC 200 (Morgan Mill Rd) and NC 218

### **Bridge Improvements**

Bridge improvements on SR 1004 (Lawyers Rd) and SR 1525 (Mill Grove Rd) near Hemby Bridge

### Safety Improvements

Construct roundabout at SR 1004 (Lawyers Rd) at SR 1532 (Indian Trail/Fairview Rd)

### \$295,000

### \$9,674,159

### \$4,466,566

### \$1,603,062

### \$1,569,098

### \$1,568,700

### \$1,361,700

# **Union County Continued**

### **Highway Planning and Construction**

Facilities for pedestrians/bikes, install roundabout in Union County, Weddington-Matthews Rd at Tilley Morris Rd

### Highway Planning and Construction

Construct a roundabout in Union County on New Town Rd at Marvin Rd

## Safety Improvements

Construct roundabout on SR 1315 (New Town Rd) and SR 1319 (Ennis Rd/Broomes Old Mill Rd) near Weddington

### Safety Improvements

Construct roundabout SR1315 (New Town Rd) and SR 1008 (Waxhax Indian Trail) in Wesley Chapel

### Safety Improvements

Construct turn lanes on NC 16 (Providence Rd) and Gray Byrum near Waxhaw

### Safety Improvements

Intersection improvements for SR 1357 (Potter Rd) from SR 1364 (Pleasant Plains Rd) to SR 1009 (Old Monroe Rd)

### Highway Planning and Construction

Construct a roundabout in Union County on New Town Rd at Marvin Rd

# **Union County Continued**

### Safety Improvements

\$1,352,500

\$1,192,000

\$765,000

\$621,736

\$510,029

\$400,000

\$362,000

Install roundabout on NC 75 (Waxhaw Hwy) and SR 1007 (Rocky River Rd)/SR 1150 (Old Waxhaw Monroe Rd) near Monroe

### Pedestrian Improvements

Construct roundabout Weddington-SR 1344 (Matthews Weddington Rd) at SR 1362 (Chestnut Ln)

### **Bridge Replacement**

Replace Bridge #1790021 over Stewart's Creek on SR 1681

### \$322,584

### \$298,982

### \$120,000

# Wake County

### **Raleigh-Durham International - RDU**

\$14,698,288

\$2,250,000

The money can be invested in runways, taxiways, safety and sustainability projects, as well as terminal, airport-transit connections and roadway projects

### Falls Lake

Installation of fabricated service and emergency gates and replace and upgrade piezometers

### **Highway Planning and Construction**

Draining, paving, grading, structure, ITS, signals by contracts: I-40 from I-440/US 64 (Exit 301) to the US 70 Clayton BYP

### Highway Planning and Construction

\$50,721,837

\$40,181,265

\$24.634.521

\$17.726.363

\$94.077.368

Interchange: Raleigh-I-440 (Cliff Benson Beltline), SR 1313 (Walnut St), SR 1728 (Wade Ave)

### Highway Planning and Construction

Draining, paving, grading, and structure: US 70 West, SR 2565 (Sadisco Rd), West of SR 1915 (Turnage Rd)

### Highway Planning and Construction

Interchange: Raleigh-I-440 (Cliff Benson Beltline), SR 1313 (Walnut St), SR 1728 (Wade Ave)

### **Highway Planning and Construction**

Revis Interchange and construct auxiliary lane on I-40 WB from SR 3015 to I-540; I-40 and SR 3015 (Airport Blvd)

# Wake County Continued

### **Traffic Management**

Install statewide ITS device operations in various locations

### **Buses and Bus Facilities**

Town of Cary: Buses and bus facilities

### Highway Planning and Construction

Drainage, paving, grading, structures, ITS, signals by contract on I-40 from I-440/US 64 (Exit 301) to the US 70 Clayton BYP

### **Highway Planning and Construction**

Interchange major widening on NC 54 (Hillsborough St) from SR 1664/3074 (Blue Ridge Rd) in the vicinity of NC RR CSX CORP and Norfolk southern in Raleigh (comp W/U-2719: I-440/US 1 South of SR 1313 (Walnut St) to North of SR 1728 (Wade Ave)

### **Rehab and Restoration**

Pavement rehab on I-40 from SR 1728 (Wade Ave) to I-440/US 1  $\,$ 

### **Highway Planning and Construction**

Complete street on Old Wake Forest Rd/SR 2015 (Dixie Forest Rd)/SR 3555 (Old Wake Forest Rd) from SR 2015/2041 (Spring Forest Rd) to US 1 (Capital Blvd)

### Highway Planning and Construction

Widening SR 1650 (Reedy Creek Rd) from N Harrison Ave to 600' S of Watts Pond Ln

### \$14,300,000

### \$11,787,275

### \$10,000,000

### \$4,250,000

### \$4,159,236

### \$2,558,965

### \$2,335,000

# Wake County Continued

### **Highway Planning and Construction**

US 401 Rolesville BYP from SR 2225 (Louisburg Rd) to NC 96 (Zebulon Rd)

### **Highway Planning and Construction**

\$1,452,800

\$1,478,960

6700 linear feet of Greenway from Mingo Creek Greenway and Knightdale Station Park

### Wetland Mitigation

\$1.449.445

\$1.444.745

Mitigation FY17, US 401 from NC 96 to SR 1103 (Flat Rock Church Rd/ Clifton Pond Rd)

### **Highway Planning and Construction**

Widen I-440/US 1 West of Ridge Rd to E of US 70 (Glenwood Ave) in Raleigh; construct new interchange at Ridge Rd to connect with Crabtree Valley Ave, realign I-440/US1 interchange with US 70 (Glenwood Ave) and realign and widen Crabtree Valle Ave between SR 3009 (Edwards Mill Rd) and Ridge Rd

### **Highway Planning and Construction**

Widen roadway and install pedestrian enhancements on Cary-SR 1650 (Reedy Creek Rd) NC 54 TJ SR 1652 (Harrison Ave)

### **Higway Planning and Construction**

I-40 West of SR 1728 (Wade Ave, MP 289), East of SR 1319 (Jones Franklin Rd, MP 294)

### Safety Improvements

Reconstruct interchange on I-40 at I-440/US1/64 intersection

# Wake County Continued

### **Highway Planning and Construction**

Widen to 4 lane divided facility on SR 2542 (Rock Quarry Rd) from Olde Birch Rd to SR 2544 (Sunnybrook Rd)

### **Highway Planning and Construction**

Grading, paving, drainage, signals, culvert by contract on US 401 FR NC 96 to SR 1103

### **Highway Planning and Construction**

US 1 from I-540 to North of SR 2006 (Durant Rd)

### Safety Improvements

Intersection improvements on NC 42 at SR 1173 (Barefoot Rd)

### Pedestrian Improvements

Upgrade roadway to complete street: Lake Boone Trail from I-440 to Ridge Rd

### Safety Improvements

Safety improvements on SR 2509 (Mial Plantation Rd) at SR 2506 (Major Slade Rd)

### **Highway Planning and Construction**

Grading, paving, drainage, signals, culvert by contract on US 401 from NC 96 to SR 1103

### Safety Improvements

Comprehensive Safety Action Plan for Raleigh re: Vision Zero

\$1.365.000

\$1,287,750

# \$1,335,000

### \$1,228,060

### \$1,196,606

### \$1,192,072

### \$1,021,500

### \$1.011.200

### \$975,600

### \$957.360

### \$800.000

# Wake County Continued

### **Highway Planning and Construction**

Extend culvert, widen pavement, construct soil shoulder, improve superelevation and resurface on NC 210/SR 1309 (Old Fairground Rd) NC 50/NC 210 West of I-40 Eastbound Ramps

### Highway Planning and Construction\$633,141

\$734.080

\$577,973

\$463,125

\$400,000

\$369,735

SR 3015 Airport Blvd McCrimmon Pkwy T Factory Shoppes Rd in Morrisville

### Highway Planning and Construction

SR 1656 (Trinity Rd) at SR 1658 (Youth Center Dr)

### **Pedestrian Improvements**

Upgrade intersection, add turn lanes, and sidewalk on NB Main St (Holly Springs -S Main St from SR 1152 (Holly Springs Rd) to Earp St

### Safety Improvements

Upgrade roadway to improve capacity, safety and traffic operations including interchanges at various locations: US 70 (Glenwood Ave) I-540 To SR 3100/SR 3109 (Brier Creek Pky)

### Highway Planning and Construction\$399,470

Interchange on I-40 and SR 1002 (Aviation Pkwy)

### Highway Planning and Construction

Construct ADA compliant curb ramps at various locations in Rolesville, Wake Forest, and Wendell

# Wake County Continued

### **Rehab and Restoration**

Rehabilitation on US 70 (future I-42) from SR 1003 (Buffalo Rd) to the Wayne County line

### Highway Planning and Construction

US 70/NC 50 FR SR 2026 (Hammond Rd)/SR 2812 (Timber Dr) in Garner

### **Highway Planning and Construction**

I-440/US 64 from the I-40 (Exit 301) North of US 64/264 (Knightdale BYP)

### Safety Improvements

SR 3109 (Brier Creek Pky) at SR 1644 (Globe Rd)

### Safety Improvements

Upgrade intersection in Raleigh on SR 1007 (Poole Road) at SR 2233 (Smithfield Rd)

### **Pedestrian Improvements**

Construct sidewalk to fill in gaps, SR 1637 (Church St) from SR 301 (Morrisville-Carpenter Rd) to the Durham County line in Morrisville

### Safety Improvements

Traffic signal installation on SR 3109 (Brier Creek Pkwy) at Alm St and Fossil Creek Ct

# Safe Streets for All Action Plan Grant to Knightdale \$200,000

Comprehensive safety study for the Town of Knightdale

### \$364,132

### \$350,000

### \$345,393

### \$323,315

### \$254,600

### \$240,000

### \$212,909

# Wake County Continued

### Safety Improvements

I-40, I-495, US 63/264

# **Bike Facility**

Two-way separated bike facility on Gorman St connector: bike facility connecting Reedy Creek Greenway Trail to the Rocky Branch Trail

### **Pedestrian Improvements**

Construct pedestrian refuge islands and revise curb ramps/crosswalks and pavement markings in Raleigh on SR 1820 (Lead Mine Rd) at SR 1827 (Lynn Rd)

### **Highway Planning and Construction**

Grading, drainage, paving, structure by contract on Bridge #1830248 over Mahler's Creek on SR 2703

### Safety Improvements

Intersection improvement on SR 1375 (Lake Wheeler Road) at SR 1393 (Hilltop Needmore Rd)

### Safety Improvements

Revise traffic signals, curb ramps, pavement markings on SR 2215 (Buffaloe Rd) at SR 2214 (Southhall Dr), Brintons Cottage St and SR 2215 (Buffaloe Rd) at Valley Stream Dr

### **Highway Planning and Construction**

Morrisville - Crabtree Creek Greenway

# Wake County Continued

# Highway Planning and Construction

Two-way separated bike facility on Gorman St connector: bike facility connecting Reedy Creek Greenway Trail to the Rocky Branch Trail

### Safety Improvements

Intersection improvement on SR 1371 (Lake Wheeler Rd) at SR 1375 (Simpkins Farm Rd)

### Safety Improvements

Convert intersection into single multi-use roundabout: Garner – SR 2700 (White Oak Rd) from SR 2709 (Ackerman Rd), SR 2547 (Hebron Church Rd) and SR 2700 (White Oak Rd)

### Bridge Replacement

Replace bridge over White Oak Creek on SR 2555

\$129,786

### \$144,000

\$132,300

\$152,955

\$152,000

\$151,368

\$145,520

### \$122,267

### \$120,000

### \$113,460

### \$100,000

# Warren County

### High-Speed Internet - Warren and Halifax Counties

\$17,467,025

This Rural Development investment will be used to deploy a fiber-to-thepremises network to connect 5,434 people, 100 businesses, 76 farms and 22 educational facilities to high-speed internet in Halifax and Warren Counties in North Carolina

### **Highway Planning and Construction** \$846,892

I-85 from South of NC 39 (MP 213.5) to US 1 (MP 232.5)

### **Highway Planning and Construction** \$166,329

I-85 South of US 158-Vance County/SR 1237 (Manson Rd) Warren County

### Safety Improvements

\$135,000

\$110.000

Intersection realignment US 1/158 AT SR 1237 (Mason Drewry Rd)

# Washington County

**Plymouth Municipal - PMZ** 

The money can be invested in runways, taxiways, safety and sustainability projects, as well as terminal, airport-transit connections and roadway projects

# Watauga County

### **Highway Planning and Construction**

Widen roadway to four lanes divided on US 221 North of South Fork River to South of NC 194

### **Highway Planning and Construction**

US 221/US 421 Watauga County/SR 1003 (Idlewild Rd) Ashe County

### Construction

The Banner Elk project consists of reducing lake water level, repairing damage to the bridge piers, and replacing pre-compressed foam-supported silicone material at abutment bridge joints and asphalt concrete wearing surface

### **Highway Planning and Construction**

Widening: NC 105 from SR 1136 in Watauga County to SR 1107 in Boone

### **Highway Planning and Construction**

Widen roadway to four lanes divided on US 221 North of South Fork River to South of NC 194

### \$3,486,301

### \$2,597,673

### \$539,673

### \$360.000

### \$172,057

# Wayne County

### Mount Olive Municipal - W40

\$110,000

\$3.764.049

\$3,684,789

\$1,182,801

The money can be invested in runways, taxiways, safety and sustainability projects, as well as terminal, airport-transit connections and roadway projects

### Highway Planning and Construction

US 70 (Goldsboro BYP) E SR 1300 (Salem Church Rd) E SR 1556 (Wayne Memorial Dr)

### **Rehab and Restoration**

US 117 (future I-795) from US 70 to the Duplin County line

### Safety Improvements

Pavement rehab in NC 581 between SR 1317 (Buck Swamp Rd) and SR 1324 (Nor-Am Rd)

### **Rehab and Restoration**

Drainage, grading, guardrail by contract on I-795 from the Wilson County line to SR 2075 (Ash St)

### **Highway Planning and Construction**

SR 1556 (Wayne Memorial Dr) SR 1622 (Woodside Dr) SR 1752 (Saulston-Patetown Rd)

### Safety Improvements

Install all way stop utilizing existing overhead flashers on NC 111 at SR 1754 (Zion Church Rd)

# Wilkes County

### Wilkes County - UKF

The money can be invested in runways, taxiways, safety and sustainability projects, as well as terminal, airport-transit connections and roadway projects

### Highway Planning and Construction

North Wilkesboro - US 421-SR 1226-Westgate Dr-Yakin River

### W Kerr Scott Dam and Reservoir

Project office and control tower generator replacement, replace and upgrade piezometers, and repair sinkhole at Warrior Creek campground

### **Highway Planning and Construction**

US 421 Near SR 1301 (Fall Creek Rd)

\$308,827

\$296,677

\$137,251

### \$295,000

### \$1,148,000

### \$1,020,000

### \$410,856

# Wilson County

### Safety Improvements

\$1,227,096

\$500,000

\$397,378

\$210,283

\$200,000

Improve superelevation, overlay, asphalt, and construct left turn lanes at landfill entrance on NC 42/SR 1500 (Bullard Ct) SR 15202 (Tartt's Mill Rd)

### **Environmental Remediation**

Brownfields Grants will be used to assess, clean up and redevelop underutilized properties while protecting public health and the environment

### Safety Improvements

Modify median crossovers - install one directional median crossover and one median U-turn with shoulder mods on US 264 alt (Raleigh Rd) at Hayes PI and median crossover 900 feet West of Lamm Rd

### Safety Improvements

Intersection with bulb-outs on US 301 at NC 581

### **Highway Planning and Construction**

Construct ADA ramps

# **Yadkin County**

### **Highway Planning and Construction**

I-77 from South of SR 1125 (Ashbury Church Rd/MP 71) to US 21

### Safety Improvements

Yadkin and Davie Counties: install long life pavement markings on various secondary routes (approximately 73 miles in total) along various secondary routes

### **Rehab and Restoration**

Pavement rehab on I-77 in Surry and Yadkin Counties from US 21 in Yadkin (Exit 79) to mile marker 83.4 in Surry

### **Yancey County**

### Safety Improvements

Install long life pavement markings in Div 13 - various secondary routes in Burke, Mitchell, Rutherford, and Yancey Counties

### Wildfire Prevention

Community Wildfire Defense Grant program which helps communities plan for and mitigate wildfire risks as the nation faces an ongoing wildfire crisis

### \$2,477,702

### \$1,310,265

### \$910.702

\$1,440,000

### \$135.035



### SENATOR TILLIS OFFICE LOCATIONS



Charlotte 10150 Mallard Creek Rd Suite 508 Charlotte, NC 28262 Phone: (704) 509-9087



**Greensboro** 3200 Northline Ave Suite 150 Greensboro, NC 27408 Phone: (336) 885-0685



**Greenville** 1694 E. Arlington Blvd Suite B Greenville, NC 27858 Phone: (252) 329-0371



Hendersonville 1 Historic Courthouse Square Suite 112 Hendersonville, NC 28792 Phone: (828) 693-8750



**Raleigh** 310 New Bern Ave Suite 122 Raleigh, NC 27601 Phone: (919) 856-4630



Washington, DC 113 Dirksen Senate Office Building Washington, DC 20510 Phone: (202) 224-6342



tillis.senate.gov

